AOMIP School (October 23, 2012)

AOMIP/FAMOS Workshop (October 24 – October 26)

Information Package

Woods Hole Oceanographic Institution

Woods Hole, Massachusetts 02543

Quissett Campus, Clark 507

October 23-26, 2012

Dear Participants:

I would like to cordially welcome you to Woods Hole Oceanographic Institution in Woods Hole, Massachusetts, USA.

The AOMIP School for Young Scientists is scheduled for October 23 in Clark 507; The AOMIP Workshop sessions are from October 24 through October 26 in Clark 507 as well. There will be a reception on Wednesday, October 24 at 5:00pm in Clark 507. I hope your stay here in Woods Hole is comfortable and pleasant. If you have any questions or need some assistants, please do not hesitate to contact me.

Annie Doucette
Sr. Administrative Assistant
Physical Oceanography Department

Logistics Coordinator

Ms. Annie Doucette Woods Hole Oceanographic Institution Physical Oceanography Department, MS#21 Woods Hole, MA 02543

Phone: 508.289.2543 Fax: 508.457.2181

Email: adoucette@whoi.edu

HOW TO REACH WORKSHOP LOCATION

<u>Airports</u>

1. Boston Logan Airport Boston, Massachusetts

Website: http://www.massport.com/logan/default.aspx

2. T. F. Green Airport Warwick, Rhode Island

Website: http://www.pvdairport.com/

Note: there are no direct busses to Cape Cod from T. F. Green Airport

Buses from Logan airport: Peter Pan/Bonanza (http://www.peterpanbus.com/)

To get to Falmouth or Woods Hole from Boston, take the Peter Pan Bus from Logan Airport and downtown Boston to the Bus Depot in Falmouth on Depot Avenue.

IMPORTANT NOTE: Please check the website http://www.peterpanbus.com/ for possible changes on the schedule

Departure: BOSTON LOGAN AIRPORT MA

Destination: Falmouth, MA

Note that the last bus departs at 7:20 pm from Logan airport. To reach Holliday Inn from Falmouth Bus station you will need to call taxi (5-8 minutes ride).

BOSTON LOGAN AIRPORT TO FALMOUTH - MONDAY, OCTOBER 22, 2012

Please select the schedule you would like to travel on from the list below

	Departs	Arrives	Duration	nScheduleConnections	As Low As One Way
Select	8:00 AM	10:00 AM	2:00	BZ 0507	\$30.00
Select!	9:20 AM	11:30 AM	2:10	BZ 0511	\$30.00
Select:	10:20 AM	12:30 PM	2:10	BZ 0517	\$30.00
Select:	11:20 AM	1:30 PM	2:10	BZ 0519	\$30.00
Select:	1:20 PM	3:30 PM	2:10	BZ 0527	\$30.00
Select:	2:20 PM	4:30 PM	2:10	BZ 0531	\$30.00
Select:	3:20 PM	5:30 PM	2:10	BZ 0535	\$30.00
Select!	5:20 PM	7:35 PM	2:15	BZ 0553	\$30.00
<u>Select</u>	7:20 PM	9:15 PM	1:55	BZ 0563	\$30.00



Driving directions from Boston, Massachusetts

Head southeast and take a slight right toward Harborside Drive. Follow on for signs to I-90W. Turn right toward Harborside Drive. Turn left at Harborside Drive. Turn left onto the ramp to I-93/Williams Tunnel/I-90W. Merge onto I-90W/Mass Pike/Ted Williams Tunnel. Take exit 25-24 to merge onto I-93S/US-1S. Follow I-93S to Route 3 south.

Stay on Route 3 south; follow signs for Cape Cod. Cross the Sagamore Bridge, take the first exit off Route 6, and follow signs for Falmouth and Route 28. Travel south along the Cape Cod Canal until you reach the rotary at the base of the Bourne Bridge. Three quarters of the way around the rotary, bear right and continue south on Route 28.

At the second rotary on Route 28, travel halfway around, bearing right to continue south to the town of Falmouth. Bear right at the Gulf station onto Woods Hole Road. Travel two and one-half (2.5) miles to WHOI's Quissett campus (on the left), or four (4) miles to WHOI's facilities in the village of Woods Hole. Please note that parking is extremely limited in the village, especially in summer.

Driving directions from Providence, Rhode Island

Head east on Airport Connector Road E. Slight left toward Airport Connector Road W. Slight right toward Airport Connector Road W (signs for I-95). Continue straight onto Airport Connector Road W. Merge onto I-95 N via the ramp to Providence. Take exit 20 to merge onto I-195 E/US-6 E toward East Providence/Cape Cod. Continue to follow I-195 E entering Massachusetts. Take exit 22A to merge onto Route 25E toward Cape Cod. Continue on Rout 28. Follow signs for Cape Cod. Cross the Bourne Bridge, travel halfway around the rotary on the Cape side of the bridge, and follow signs to Route 28, Falmouth, and Woods Hole. Continue south on Route 28. as directed below.

At the second rotary on Route 28, travel halfway around, bearing right to continue south to the town of Falmouth. Bear right at the Gulf station onto Woods Hole Road. Travel two and one-half (2.5) miles to WHOI's Quissett campus (on the left), or four (4) miles to WHOI's facilities in the village of Woods Hole. Please note that parking is extremely limited in the village, especially in summer.

Hotels

1. Name: Holiday Inn Cape Cod – Falmouth

(www.holidayinn.com/falmth/capecod)

<u>Important note</u>: Reserved hotel for AOMIP. When you call the hotel, please tell them you are with the WHOI-AOMIP Workshop and that your group code is "AOM".

Address: 291 Jones Road Falmouth, MA 02540 Phone: (508) 540-2000

Reservations can be made online using this link: http://www.holidayinn.com/redirect?path=hd&brandCode=hi&localeCode=en ®ionCode=1&hotelCode=FMHMA& PMID=99801505&GPC=AOM

Or you can call 1-800-HOLIDAY (465-4329) directly providing AOM or WHOI-AOMIP group code. All rooms have two double beds and are non-smoking.

Reservations received within WHOI-AOMIP room block will be accepted until the date of **09/25/12**. All reservations received after this date will be accepted on a space available basis. All individual guaranteed reservations will be held the night of the arrival date. If the guest does not arrive, or reservation is not cancelled 48 hours prior to the date of arrival, either the guest or the organization will be billed for one night's rate plus tax.

Check-In time is 3:00 P.M. or later. Anyone arriving prior to 3:00 P.M. will be accommodated as soon as possible, but should be advised that there may be a wait. Check-out time is 11:00 A.M. Arrangements can be made for baggage storage with our front desk staff.

[&]quot;AOM" discount rate is \$89 per night plus 9.7% taxes.



2. Name: Inn on the Square: http://www.innonthesquare.com/

<u>Important note:</u> Recommended hotel, but there is **no** agreement for the AOMIP Workshop

Address: 40 North Main Street

Falmouth, MA 02540 Phone: (508) 457-0606 Toll free: (800) 676-0000

Website: http://www.innonthesquare.com/

3. There are also many other hotels in Falmouth and you can find them at: http://www.falmouthvisitor.com/lodging.htm or any other similar websites.

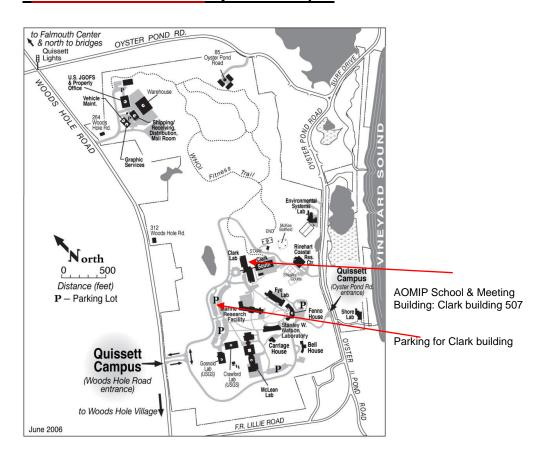
MAPS

Woods Hole Oceanographic Institution

Woods Hole, Massachusetts 02543 Phone: 508.548.1400

Website: http://www.whoi.edu/

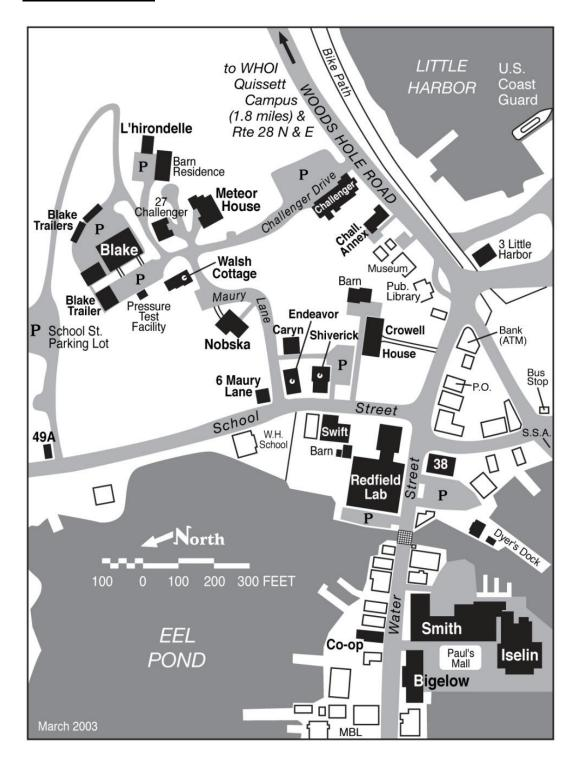
1. WORKSHOP LOCATION: Quissett Campus



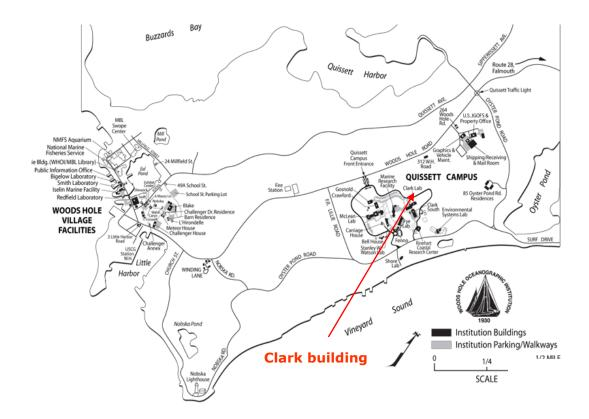
Directions to Clark Building:

Enter Quissett Campus. Take a left at the stop sign. Follow road until you see parking area on the right (marked P on the map). Please leave your car parked in that lot. Continue to follow the map for Clark building

2. Village Campus



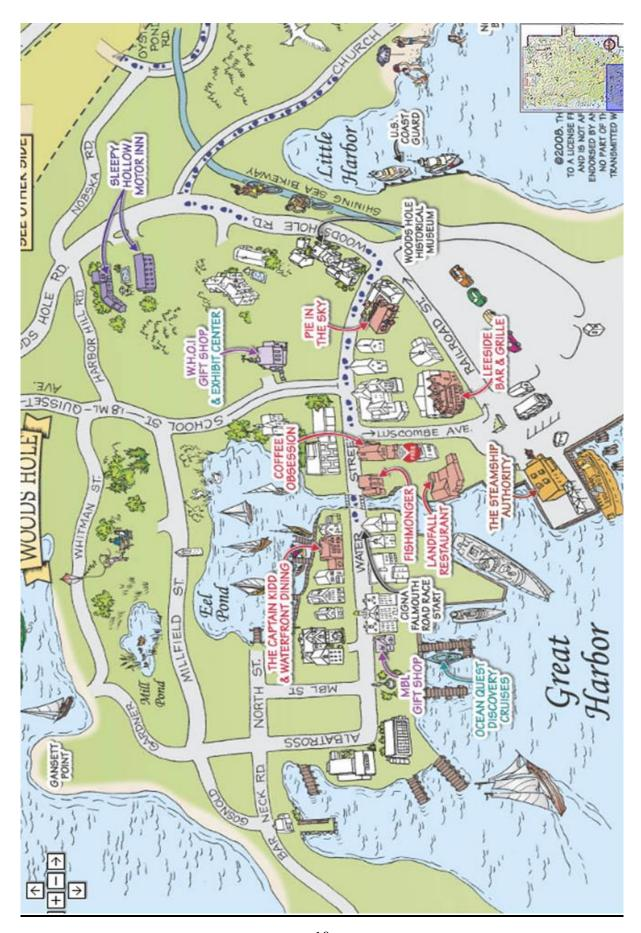
3. Overview map of both campuses



New England Maps

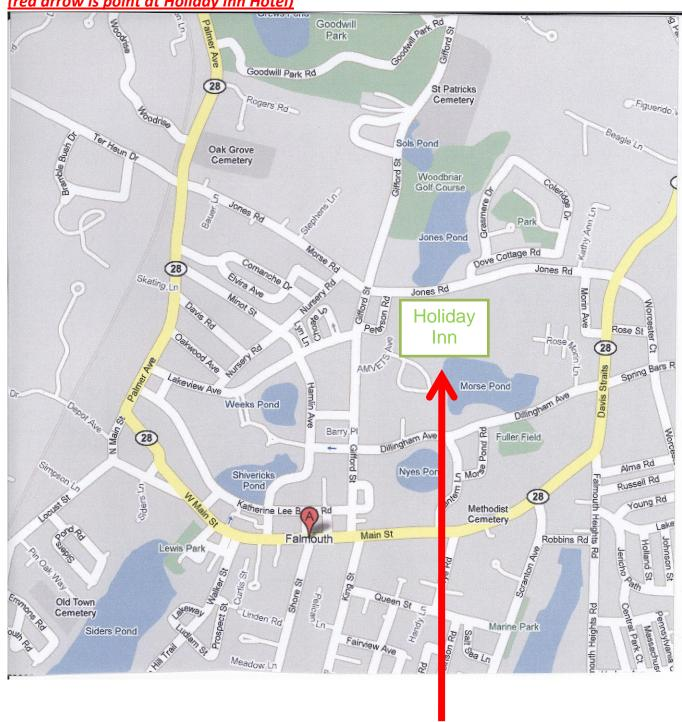


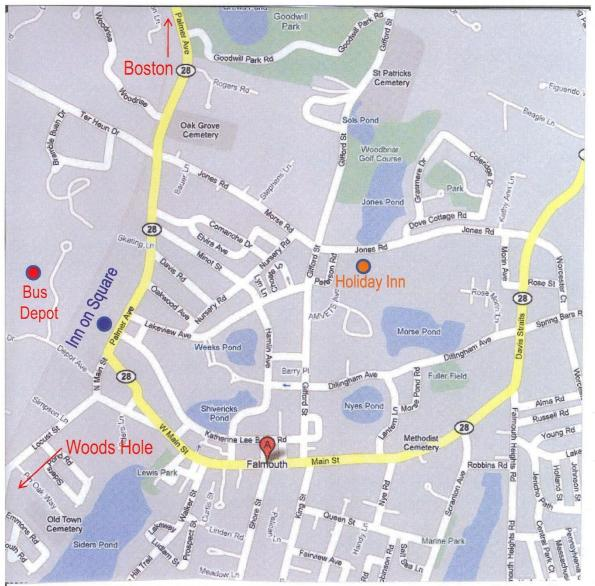




Falmouth, Massachusetts Map







SEE LOCATIONS OF HOTELS AND FALMOUTH BUS STATION (BUS DEPOT) HERE. Note: There is a three minute walking distance from bus station and Inn on The Square.

Falmouth Town Map



Bus Depot



Inn on Square

40 North Main Street, Falmouth, MA 02540 508.457.0606

Directions from Boston Logan Airport – Distance 70mil.

Route I-93 S to Route 3 S. Travel over the Sagamore Bridge. Take first exit (exit 1). At the end of the exit, turn left at light. Proceed to rotary to Route 28 S (3rd exit on rotary). Follow 13 miles to first traffic light. Continue straight through the traffic light. (Once in Falmouth, Route 28 is also known as North Main Street). In Falmouth, you will pass the Steamship Authority parking lot on the right. From there, the Inn on the Square is located three blocks down on the right at 40 North Main Street.



Holiday Inn Cape Cod - Falmouth

291 Jones Road, Falmouth, MA 02540 508.540.2000 Directions from Boston Logan Airport - Distance 70mil.

Route I-93 S to Route 3 S. Travel over the Sagamore Bridge. Take first exit (exit 1). At the end of the exit, turn left at light. Proceed to rotary to Route 28 S (3rd exit on rotary). Follow 13 miles to first traffic light and turn left on Jones Road. Hotel is one half mile on right .