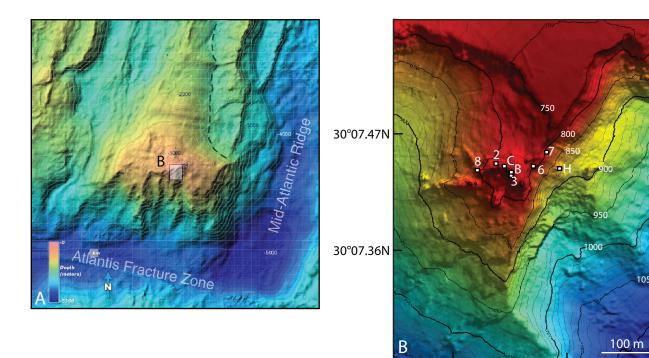
Maps of Lost City Field



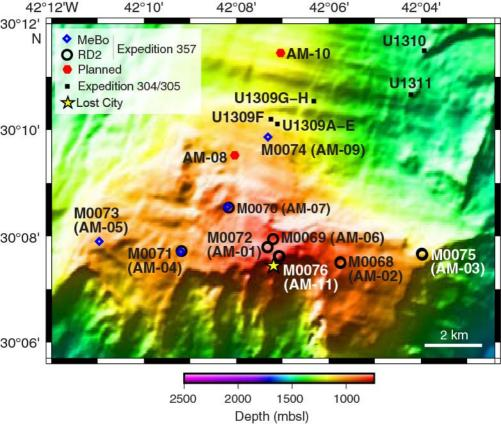
42°14.73N

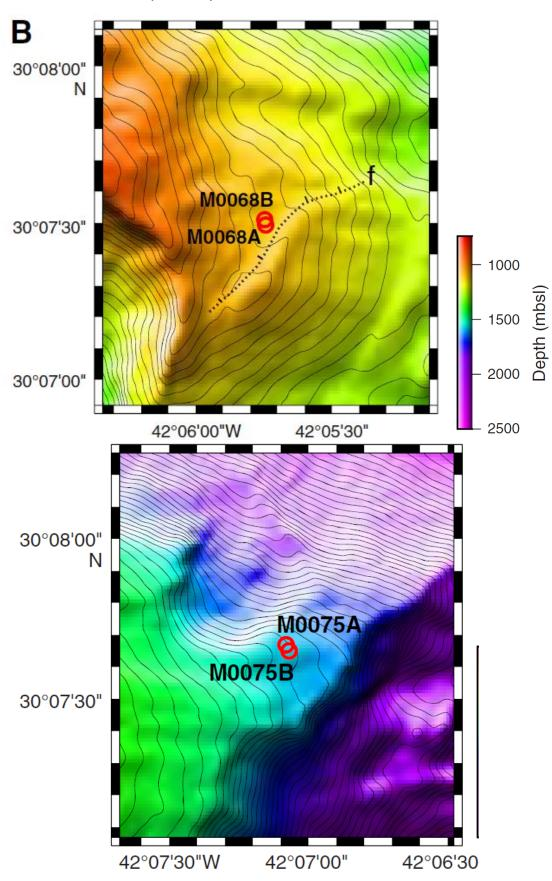
1050

42°14.86N

Figure 1.

Maps of IODP Expedition 357 Borehole Locations





Maps of Expedition 357 Boreholes. Contour interval = 20 meters

