

Pioneer 8 Deployment

Installation Readiness Review

May 16, 2017



Pioneer 8 Deployment

Inshore

• CP03ISSM

Central Inshore

• CP02PMCI

- Central
- Central Offshore
- CP02PMCO

Offshore

• CP04OSSM, CP04OSPM

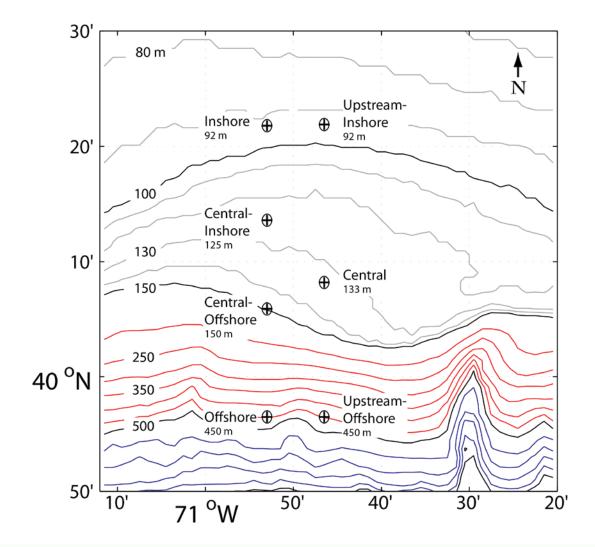
Upstream Offshore

Upstream Inshore

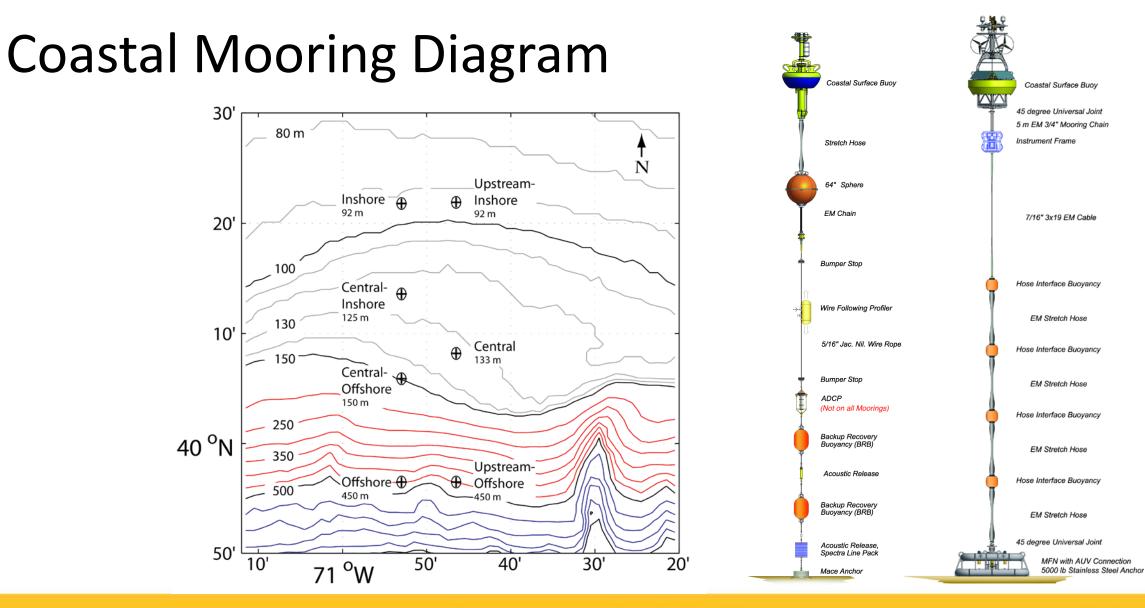
CP02PMUI

CP01CNSM

• CP02PMU0



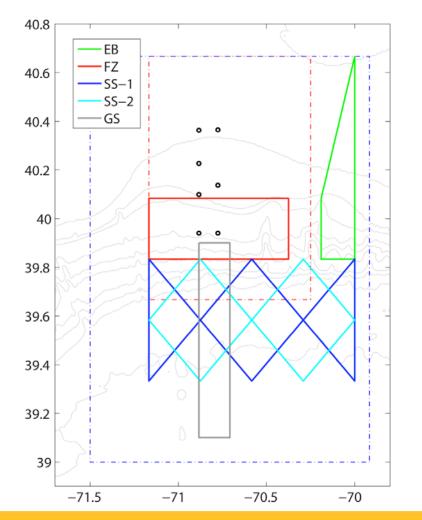






) b 3

Pioneer Glider Lines





Name	Region	Buoyancy Engine	Pioneer-8
EB	Eastern Boundary	200 m	Planned deployment
FZ-1	Frontal Zone	1000 m	Planned deployment
SS-1	Slope Sea	1000 m	Planned deployment
SS-2	Slope Sea	1000 m	Not planned
FZ-2	Frontal Zone	200 m	Not planned
GS	Gulf Stream	1000 m	Not planned



Variations from the Baseline

- Moorings
 - No fuel cells on any Surface Mooring
 - NSIF CTDBPs taking only one sample every 15 minutes (baseline is 3 minute bursts every 15 minutes)
- Gliders/AUVs
 - Deploying 3 of 6 Coastal Gliders
 - 1 of 2 Coastal Profiling Gliders deployed
 - Only 1 of 2 AUVs being deployed
 - Completion of draft report on glider investigations with a list of corrective actions to be completed prior to Pioneer 8



Cruise Objectives

Primary Objectives

- 01-3. Recover 3 Coastal Surface Moorings/Anchors (ISSM, OSSM, CNSM)
- *04-8.* Recover 5 Coastal Profiler Moorings (PMUI, PMUO, PMCI, PMCO, OSPM)
- *O9-13.*Recover 4 anchors from previous deployments(ISSM-4, PMCO-6, PMUI-7, PMUO-4), plus anchor and line pack from OSPM-5
- 014. Recover 2 deep (FZ-1, SS-1) Coastal Gliders
- *015-17.* Deploy 3 Coastal Surface Moorings (ISSM, OSSM, CNSM)
- 018-22. Deploy 5 Coastal Profiler Moorings (PMUI, PMUO, PMCI, PMCO, OSPM)
- *O23-24.* Deploy 3 gliders: 2 deep (FZ-1, SS-1) and 1 shallow (EB)
- *O25.* Conduct multiple AUV missions in vicinity of moored array



Cruise Objectives (continued)

Primary Objectives (cont.)

- *O26.* Conduct CTD casts with water sampling at the deployment and recovery sites
- *O27.* Carry out shipboard underway sampling in support of field calibration/validation.



Cruise Objectives (continued)

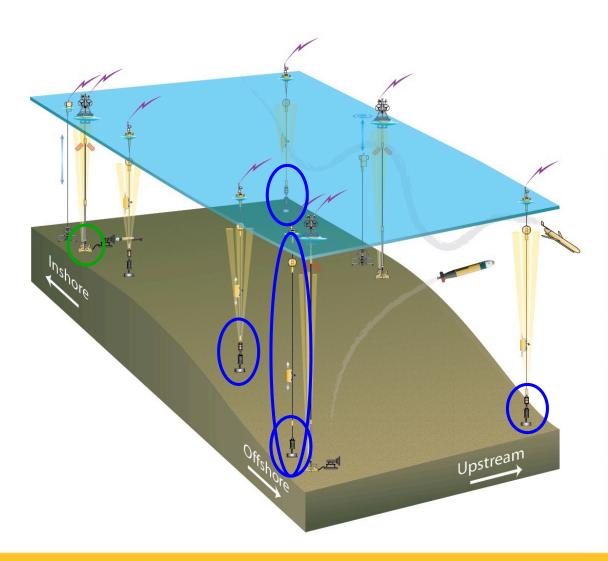
Additional Objectives

- A1. Conduct ship vs. buoy meteorological comparisons at each CSM site
- *A2.* Conduct CTD surveys (no bottle samples) in the vicinity of the moored array
- *A3.* Conduct underway surveys (ADCP, EK-80) in the vicinity of the moored array.



Pioneer 8 Leg 1

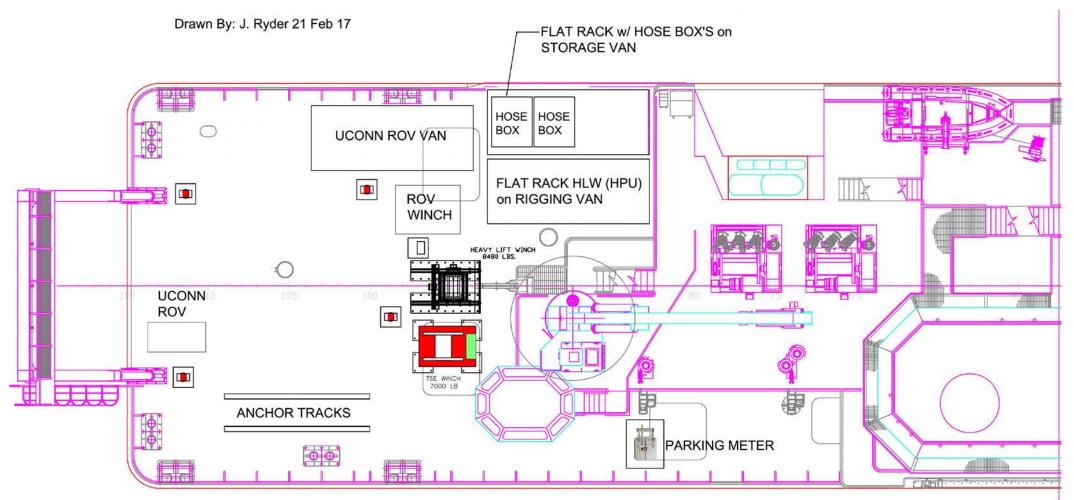
- Recover 4 Coastal Profiler Mooring Anchors:
 - CP02PMUI-00007
 - CP02PMCO-00006
 - CP02PMUO-00004
 - CP04OSPM-00005
- Recover 1 Coastal Surface Mooring Anchor and ARM:
 - CP03ISSM-00004
- Recover Coastal Profiler Mooring
 - CP04OSPM-00006







Pioneer 8 Leg 1 Deck Plan







Pioneer 8 Leg 1 Cruise Schedule

28-29 May

- In-port WHOI
- Staging and Loading for Leg 1
 30 May
 - Complete loading, depart WHOI

31 May

- Recover CP03ISSM-00004
 anchor & ARM
- Recover CP02PMUI-00007
 anchor

1 June

- Recover CP04OSPM-00005
 anchor & line pack
- Recover CP04OSPM-00006

2 June

- Recover CP02PMCO-00006
 anchor
- Recover CP02PMUO-00004
 anchor
- 3 June
 - Arrive WHOI, offload

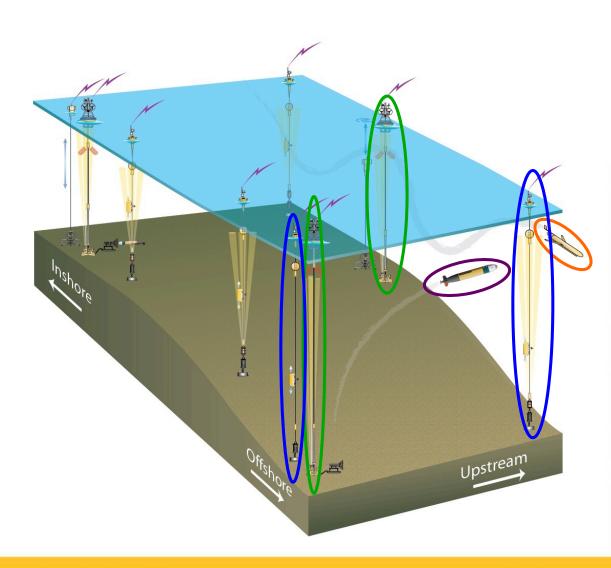


Pioneer 8 Leg 2

- **Turn Coastal Surface Moorings**
- CP04OSSM
- CP01CNSM
- **Turn Coastal Profiler Moorings**
- CP02PMUO
- CP04OSPM
- **Turn Coastal Gliders**
- Deploy 2 deep Gliders 336, 376 (FZ, SS)
- Deploy 1 shallow Glider 339 (EB)
- Recover 2 deep Gliders (FZ, SS)

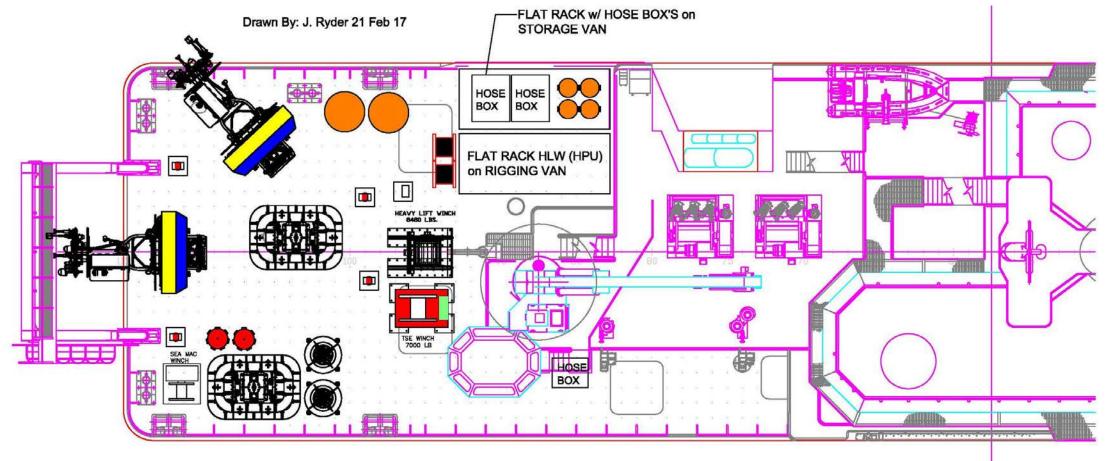
AUV

• Expeditionary missions





Pioneer 8 Leg 2 Deck Plan





Pioneer 8 IRR



Pioneer 8 Leg 2 Cruise Schedule

4 June

- In-port WHOI, loading for Leg 2
- SOO-LARS test

5 June

- Complete loading, depart WHOI
- Recover gliders
- Deploy shelf glider (EB)

6 June

- Deploy CP04OSSM-00006
- CTD cast
- Deploy slope gliders (FZ, SS)
- CTD cast

7 June

- Recover CP04OSPM-00006 anchor?
- CTD casts
- Deploy CP04OSPM-00007

8 June

- Recover CP02PMUO-00008
- CTD casts
- Deploy CP02PMUO-00009

9 June

- Recover CP04OSSM-00005
- Assess CN profiling glider
- Deploy CP01CNSM-00007

10 June

- Recover CP01CNSM-00006
- CTD cast
- Start along-shelf AUV survey
- 11 June
 - Complete AUV survey
- 12 June
 - Arrive WHOI, start offloading



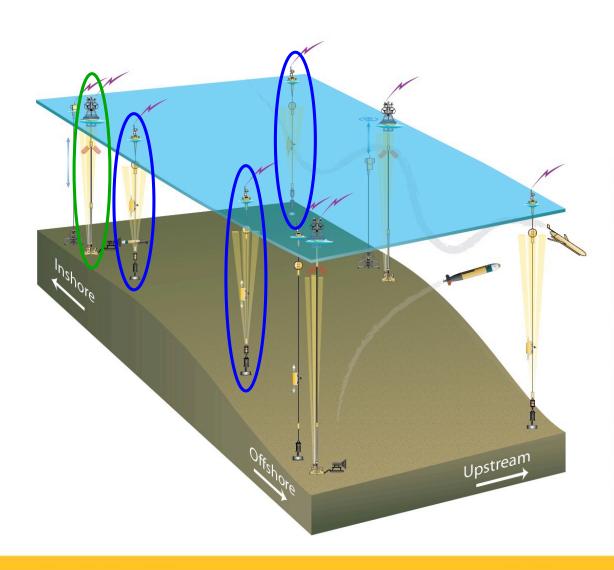
Pioneer 8 Leg 3

Turn Coastal Surface Mooring

• CP03ISSM

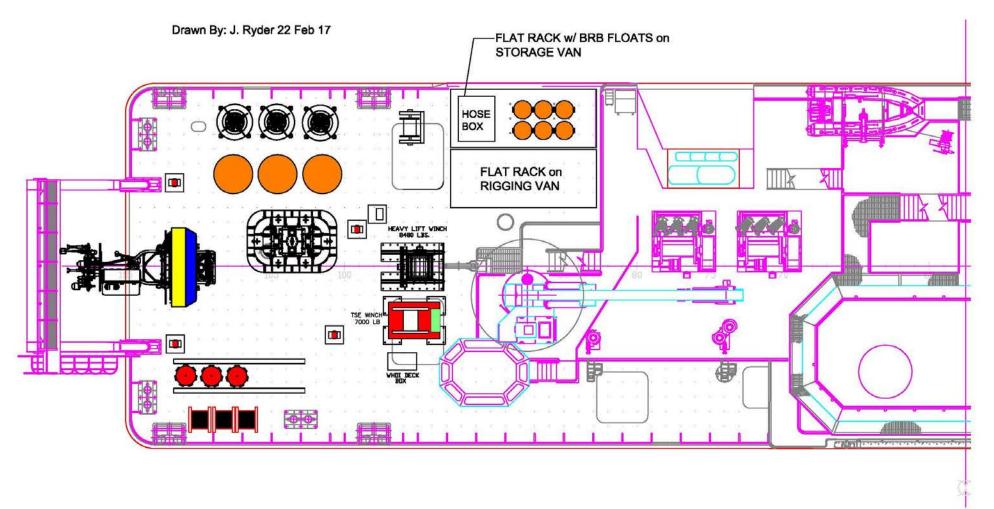
Turn 3 Coastal Profiler Moorings

- CP02PMCO
- CP02PMCI
- CP02PMUI





Pioneer 8 Leg 3 Deck Plan





Pioneer 8 IRR



Pioneer 8 Leg 3 Cruise Schedule

13 June

• In port, Staging & loading for Leg 3

14 June

- Complete loading
- Depart WHOI

15 June

- Deploy CP03ISSM-00006
- CTD casts
- Recover CP03ISSM-00005

16 June

- Recover CP02PMCO-00007
- CTD casts
- Deploy CP02PMCO-00008

17 June

- Recover CP02PMCI-00007
- CTD casts
- Deploy CP02PMCI-00008

18 June

- Recover CP02PMUI-00008
- CTD casts
- Deploy CP02PMUI-00009

19 June

- Cross-shelf CTD survey
- Complete primary objectives as needed

20 June

• Arrive WHOI, offload



	Item	Ready	
1	All instruments planned for the deployment are integrated onto the platforms or are ready to be integrated at sea	\checkmark	
2	All instruments have been tested successfully	\checkmark	
3	All platforms have been tested successfully	\checkmark	To be completed prior to deployments
4	Emergency process, procedures, and contacts are ready	\checkmark	
5	Safety training is complete	\checkmark	
6	Operations training is complete	J	
7	Cruise staffing is in place	J	
8	The associated shore facilities (OMCs and/or shore station) are ready	V	
9	System for sea-to-shore data communication is ready	\checkmark	
10	Data from all Instruments can be captured by CI. (If not, attach a document detailing the alternate plan.)	\checkmark	
11	All platforms can be commanded and controlled	\checkmark	
12	Initial mission plans are developed and documented for mobile assets	\checkmark	To be posted following deployments
13	Initial sampling strategies are developed and documented for all instruments to be deployed	\checkmark	
14	All permits, clearances, and authorizations are in place	\checkmark	
15	All PATONs are in place	\checkmark	
16	The property management system has been updated for those items that are covered by the Property Management Plan	\checkmark	To be done following deployment



OL IRR Checklist Item

- *#1 All instruments planned for the deployment are integrated onto the platforms or are ready to be integrated at sea*
- #3 All platforms have been tested successfully
- #11 All platforms can be commanded and controlled

CGSN Evidence


- Moorings
 - Initial checklists for mooring integration

(*Operations > Coastal Pioneer Cruises > Pioneer 8 Deployment* Mooring folders in Vault; and to (*CG EA*) Moorings in Alfresco)

- Coastal & Coastal Profiling Gliders
 - Functional Checkout Test Results

(To be completed and posted to Vault and OOI > ARCHIVE > Test Documents > (CG EA) Gliders folder in Alfresco)







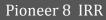














OL IRR Checklist Item

#2 All instruments have been tested successfully

CGSN Evidence

- Fixed Instruments
 - Quality Conformance Test Results
 - Pre-deployment Test Results OPTAA & NUTNR to be done after burn-in (*OOI > ARCHIVE > Test Documents > (CG EA) Instruments* folder in Alfresco)
- Wire Following Profiler
 - Quality Conformance Test Results

(OOI > ARCHIVE > Test Documents > (CG EA) Profilers folder in Alfresco)



OL IRR Checklist Item

#4 Emergency process, procedures, and contacts are ready

CGSN Evidence

- OL Notification/Reporting Procedures
 - Equipment_Notification_Escalation_Process_OOI_09_20_12_Rev -1.2.doc
 - Incident_Reporting_Process_OOI_2012_09_21_ver_1-1.doc

(OOI > REFERENCE > Process Library > Environmental, Health, and Safety folder in Alfresco)

• Emergency Contact Lists

(Operations > Coastal Pioneer Cruises > Pioneer_Operations folder in Vault)

• DISA Card Procedure (3312-10000)

(*OOI > CONTROLLED > 3000 Coastal Global* folder in Alfresco)

• Surface Mooring Recovery Procedure (3350-00001)



OL IRR Checklist Item

#5 Safety Training is complete

#6 Operations training is complete

CGSN Evidence

- Cruise participants up-to-date on WHOI EH&S training (Project_Files > Operations > 04-Deployments > Deployments Notebook > Cruise Staffing in Vault)
- UNOLS safety procedures, hydrogen safety procedures will be covered on the cruise (Initial safety meeting, Research Vessel Safety Standards and RVOC Safety Training manual available on-board and on-line)
- Glider piloting training (at TWR) complete

(*Project_Files > Documentation > Program > Program Notebook > Training >* CGSN_Training_Record.xls in Vault)



OL IRR Checklist Item

- #8 The associated shore facilities (OMCs and/or shore station) are ready
- *#9 System for sea-to-shore data communication is ready*
- #10 Data from all Instruments can be captured by CI

CGSN Evidence

- OMC is online and functional and receiving data from deployed platforms at Pioneer and all Global Arrays
- Burn-in data is being recieved by the OMC
- All data is on the Data Server and accessible by CI



OMC Platform Status

CG Platform Shore Server Dashboard

 View
 Status
 System
 CPM_CTL_ME
 Alarms
 Errors
 Msgs
 Serial Cfg
 Network Cfg
 Fault Tables
 Data

 Systeg
 All
 MPIC
 PSC
 IDE
 CVT_VMC
 Region (Status)
 Status)
 Status
 <td

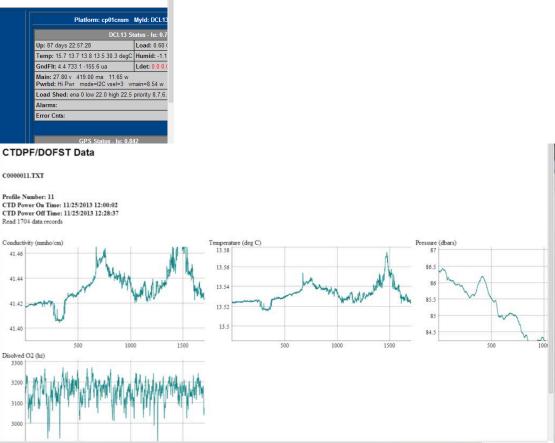
Coastal Pioneer Central Surface Mooring - Current Time: 2014/04/06 15:55:01 GMT version:

CP01CNSM D0001

D0001

P	LATFORM LIST
D	etailed Status
	BD13-06-METBK
	BD13-01-MOPAK
	<u>3D12-08-FDCHP</u>
<u>s</u>	<u>3D12-06-METBK</u>
<u>S</u>	3D12-05-WAVSS
<u>S</u>	3D12-04-PCO2A
R	D27-04-DOSTA
RI	D27-03-CTDBP
R	D27-02-FLORT
R	D27-01-OPTAA
R	<u>D26-08-SPKIR</u>
R	<u>D26-07-NUTNR</u>
R	D26-06-PHSEN
R	D26-05-ACOMM
R	D26-04-VELPT
M	FD37-04-DOSTA
M	FD37-03-CTDBP
M	FD37-01-OPTAA
M	FD35-06-PHSEN
M	FD35-05-PCO2W
M	FD35-04-VELPT
M	FD35-02-PRESE
M	FD35-01-ADCPT
M	FD00-00-ZPLSC

Platform: cp01cnsm My	ld: cpm1 Time: 2014	02/17 12:04:	41.032			Platfe	orm: cp	01cnsm	Myld: DCL	12 Tin	ne: 201	4/02/17	12:04:35.82	8			
CPM1 Status - Iu: 0.001					DCL12 Status - Iu: 1.813												
Up: 8 days 19:03:21	Load: 1.18 0.75 0.54	Eflag: 004	400000	Up: 8	7 days 2	2:57:17		L	ad: 0.29 0.	29 0.23	Eflag	: 00000	60				Up: 87
Temp: 13.4 10.9 degC	Humid: -0.6%	Press: 14	.5 psi	Tem	p: 15.8 14	4.3 19.7 2	20.0 24.	9 degC H	imid: -1.0%	6	Pres	а: 14.5 p	si				Temp:
GndFlt: 2.4 -81.0 727.0 -3.6 ua	Ldet: 1208.0 1201.0 m	v Enable: g	f=0f ld=03	Gndl	Flt: 1.6 72	21.8 -266	.9 ua	L	let: 0.0 0.0	mv	Enab	le: gf=0	7 Id=00				GndFlt
Main: 28.60 v 360.00 ma 10.3	10 w	wtc 0.00 v	vpc 1		: 28.60 v												Main: 1
CPM Heartbeat: enable 1 dtime 125 threshold 2								1=9.61 w 1			w=0.00	v				Pwrbd	
Hotel1: wake 1 ir 0 0.0 0.0 0 fwwf 0 0.0 0.0 0 gps 1 sbd 0 0 pps 0 dcl 66 esw 1					na 0 low	22.0 hig	ph 22.5 pri	rity 8,7,6,5	,4,3,2,1	shed:						Load S	
dsl 1			Alan													Alarms	
Hotel2: eth0 1 eth1 0 fb1 1 fb2 0				Erro	Cnts:												Error 0
Load Shed: ena 0 low 22.0 high	22.5 priority 1,2,3 shed). tuno 1 rdo 1 (00.0.00														
RDA6: ^{28.56} 272.07 00000000 gr								lu: 0.000									
RDA7: 28.31 41.01 0000000 gf				2014	/02/17 12	:04:35.82	5 Spd:	2.30	COG: 00	0.70						CTDF	F/DOI
Alarms: CPM1=2014/02/08 17:0	3:42.404 Loss of CI sta	tus on 13918	78981		40.13622	3	Lon:	-70.76901	7 Alt: 9.20								
Error Cnts:				Fix_	q: 2		Nsat	: 9	Hdop: 0.	90						C000001	1.TXT
No cpm.wake schedule: View	r: Wake Codes Leak Detect					-	11 (M-4	0.025			_					
Timing St	atus - lu: 0.028			Defin	Timing Status - lu: 8.825 Refid: PPS											umber: 11	
	03 ms Jitter: 0.061 m				A Lock: T				S: 2014/02		04-27.0	00					ver On Tin
	s: 0001 TS: 2014/02/17		1		A LOCK.		iu ruis	es. 00001	3. 2014/02	/1/ 12.	04.21.0	00					ver Off Tin 4 data reco
							Instru	ument Po	t Status				S	chedule			
Power Controller Status	- lu: 4.178 FB2	250 () Status	- Iridium	Port	State	volt	ma	Err In	st Statu	is bad	l Id	lu	Type Stat	e Sche	I Status	Conductiv	ity (mmho
Volt: 28.40 Curr: 2573.33 m	a Chrg: 95.90%	lu:	Session Status -	1	Off	0.00 0	0.00	0 non	na	0	-1	-1.00				41.46	1242
Watts: 73.08	a Chirg: 95.90% FB2		lu:	2	Off	0.00 0	0.00	0 non	na	0	-1	-1.00					
Override: Eflag: 0100 00400000,000000	000,0c0000c9 Star	tus	Conn	3	Off	0.00 0	0.00	0 non	na	0	-1	-1.00				41.44	
Connected pv1 pv2 pv3 pv4 wt	t1 wt2 cvt GP	5	Ctl	4	On	11.90 -	4.90	0 pco		0	322	20.25				41.44	
	34 Max		XFR	5			3.30	0 wav		0	30	30.40					
BT (degC) 6.94 7.34 7.34 7.3	28.30	ation	Stats	6		11.90 1		0 met		0	32	0.43				41.42	
BT (degC) 6.94 7.34 7.34 7.3 BT (v) 28.30 28.25 28.31			s Status	7				0 non	_	0	-1	-1.00					
BT (v) 28.30 28.25 28.31 BT (ma) -2635.0 -2424.0 -2	400.0 2001.0	kUp sec					0.00	0 non	na	0	-1	-1.00				41.40	
BT (v) 28.30 28.25 28.31 BT (ma) -2635.0 -2424.0 -2 BT Net -9990 ma	ing Ela	psed sec	s	8							man:00						
BT (v) 28.30 28.25 28.31 BT (ma) -2635.0 -2424.0 -2 BT Net -9990 ma Chargi PV (ma) 2.00 0.00 0.00 171	ing Ela		s	8 dmgr				27.318 ac	:3 str:4 hlt:	1 fld:0 r	nap.00			_	_		
BT (v) 28.30.28.25.28.31 BT (ma) -2635.02424.02 BT Net -9990 ma Chargi PV (ma) 2.00.0.00.0.0171 WT (ma) 7032.00.5484.00	ing Ela	psed sec	s	8 dmgr				27.318 ac	:3 str:4 hlt:	1 fld:0 r	nap.00					D: 1 1	
BT (v) 28.30.28.25.28.31 BT (ma) -2635.02424.02 BT Net -9990 ma Charg PV (ma) 2.00.0.00.0.00171 WT (ma) 7032.00.5484.00 FC (ma) 0.00.0.00	ing Ela 16.00 Ren	psed sec	s	8 dmgr		014/02/1	7 12:04	27.318 ac ta Dir Su		1 fld:0 r	nap.oo					Disolved 3300	O2 (hz)
BT (v) 28.30.28.25.28.31 BT (ma) -2635.02424.02 BT Net -9990 ma Chargi PV (ma) 2.00.0.00.0.0171 WT (ma) 7032.00.5484.00	ing Ela 16.00 Ren	psed sec	s			014/02/1	7 12:04 cl 12 Da	ta Dir Su									02 (hz)
BT (v) 28.30 28.25 28.31 BT (ma) -2635.0 -2424.0 -2 BT Net -9990 ma Charg PV (ma) 200.000 0.00 17' WT (ma) 7032.00 5484.00 FC (ma) 0.00 0.00 VT 1376.31 105.00 1	8	psed sec	s		status: 2 Name	014/02/1 d	7 12:04 cl12 Da nt File	ta Dir Su File	nmary	Last		ed					02 (hz)
BT (v) 28.30 28.25 28.31 BT (ma) -2635.0 -2424.0 -2 BT Net -9990 ma Charg PV (ma) 2.00 0.00 0.00 171 WT (ma) 7032.00 5484.00 FC (ma) 0.00 0.00	8 dule Status - lu: 1.160	psed sec naining sec	s	Inst	status: 2 Name k2 20	014/02/1 d Currer	7 12:04 cl12 Da nt File metbk2.	ta Dir Su File log 8488	nmary Size (bytes)) Last	Modifi	ed 26					O2 (hz)
BT (v) 28.30 28.25 28.31 BT (ma) -2635 02424 02 BT Net -9990 ma Charg PV (ma) 2.00 0.00 0.00 17' WT (ma) 7032.00 5484.00 FC (ma) 0.00 0.00 10' CVT 1.376 31 105 00 1 CPM Telemetry Sched CPM Telemetry Sched	8 dule Status - lu: 1.160 ed Statu	psed sec naining sec	s	Inst I metb	status: 2 Name k2 20 a 20	014/02/1 d Currer 140217.r	7 12:04 cl12 Da nt File metbk2. oco2a.lc	ta Dir Su File log 8488 g 2214	nmary Size (bytes) 9 (0.08 mb) Last) 48) 48	Modifi 8 03:50	ed 26 35					02 (hz)

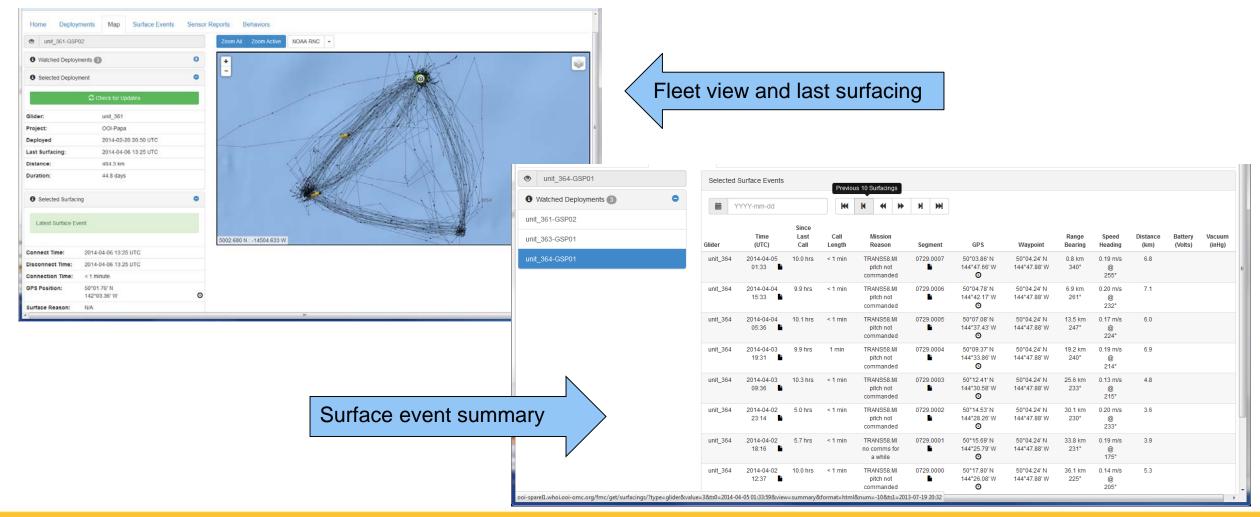




\delta 🖉 🖉



OMC Glider Fleet Status





30



OL IRR Checklist Item

#12 Initial mission plans are developed and documented for mobile assets

#13 Initial sampling strategies are developed and documented for all instruments to be deployed

CGSN Evidence

- 1102-00200 OOI Sampling Strategy Document (Released to *Alfresco*)
- Mooring Configuration Spreadsheets (*Pioneer 8 Deployment* folder in Vault & Alfresco) – Finalized post-deployment
- Mission Files for Profilers and Gliders

(Pioneer 8 Deployment/Mission Files folder in Vault) – To be posted



OL IRR Checklist Item

#7 Cruise staffing is in place

#14 All permits, clearances, and authorizations are in place

#15 All PATONs are in place

CGSN Evidence

- Cruise Plan indicates cruise participants (3204-00801 Coastal Pioneer 8 Deployment Cruise Plan in Vault; will be released to Alfresco prior to ship departure)
- Permits and PATON in place

(UACE Permit NAE-2010-1283; *Program Notebook > Field Ops > Pioneer Permit* folder in Vault) (PATON – <u>http://www.usharbormaster.com</u>)

- Navy Fleet Surface and Subsurface checked
- USCG notified
- Boatracs notified (fishing fleet)



OL IRR Checklist Item

#16 The property management system has been updated for those items that are covered by the Property Management Plan

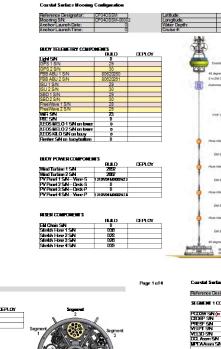
CGSN Evidence

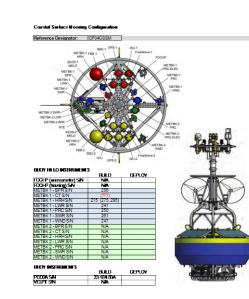
- Configuration Spreadsheets for Asset Tracking and Property Management are drafted
 - Will be completed during the deployment and submitted to the WHOI Property Office (*Pioneer 8 Deployment* folders in Vault)
- As-Built TDP index drafts posted to Alfresco
 - Indices will be completed and all documents posted Alfresco


(OOI > Technical Data Package (TDP) Repository > As-Built > Array folders in Alfresco)




- Mooring Configurations
 - Captured in spreadsheets for deployment check-offs and Asset Tracking
- As-Built TDP items
 - Deck Drawings
 - Drawing Trees
 - Assembly Drawings
 - Design Drawings
 - BOMs







Page 3 of





Page 4 of 4

_





- Calibration Info Spreadsheets to CI
 - Instrument calibration information provided to CI prior to deployment of platforms
 - Updated spreadsheets will be provided after the cruise (w/ deployment times/locations/etc.)



Questions?



Pioneer 8 IRR

