Seeding the Oceans

with Observatories

In the midst of the vast ocean, a moored observatory does its work, continually taking measurements to track oceanic and air-sea processes that influence Earth's climate.

*Members of the DEOS Steering Committee: Keir Becker, University of Miami, co-chair; Ålan Chave, WHOI, co-chair; John Baross, University of Washington; Bobb Carson, Lehigh University; John Delaney, University of Washington; Robert Detrick, WHOI; Tim Dixon, University of Miami; Fred Duennebier, University of Hawaii; Adam Dziewonski, Harvard University; Chuck Fisher, Pennsylvania State University; Chuck Nittrouer, University of Washington; John Orcutt, Scripps Institution of Oceanography; Adam Schultz, Cambridge University.

Seafloor observatories, like this one conceived for the NEPTUNE project, could host an array of sensors and serve as a base for robotic exploration.

Taking the next strategic steps to explore the Dynamics of Earth and Ocean Systems (DEOS)

Keir Becker, Professor, Rosenstiel School of Marine and Atmospheric Science, University of Miami and the DEOS Steering Committee*

Ship-borne expeditions have been the dominant means of exploring the oceans in the 20th century. Scientists aboard ships made the observations and gathered the data that confirmed the revolutionary theory of plate tectonics, which demonstrated that the earth is a complex, multi-faceted system that changes over time. But that revela-

tion also exposed a

major shortcoming

proach: its very lim-

ited ability to quan-

Geoscientists

now realize that the

earth is dynamic. It

cannot be studied

adequately in a

static manner by

simply examining

limited regions for


of the ship-based

exploratory ap-

tify change.

short periods. Traditional mapping and sampling strategies provide only infrequent, intermittent snapshots of myriad, ongoing, interlinked, global processes that actively shape the earth and have impacts on society.

- Consider these three examples:
- El Niño events, especially in 1982-1983 and



1997–1998, clearly demonstrated the profound societal impacts of dynamic earth and ocean processes and the importance of understanding their behavior.

• Over the past two decades, geoscientists have discovered entirely new ecosystems around hydrothermal vents,

whose existence is linked to ongoing or episodic volcanic and magmatic processes on and below the seafloor near mid-ocean ridges. The vents have generated exciting new lines of inquiry about the origin of life on Earth and the possibility of life on other planetary bodies that are similarly endowed with water and volcanism.

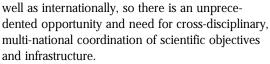
· Less well-known but certainly equally complex processes occur at subduction zones, where old seafloor sinks back into the mantle. These processes occur on scales of tens to thousands of kilometers over months to hundreds of millions of years, yet they generate catastrophic earthquakes and tsunamis that occur in seconds over small areas around the Pacific "Rim of Fire," for example. Subduction processes also play an important role in recycling chemicals to the mantle, and they are a primary cause of tectonic uplift and mountain- and island-building on Earth.

To fully understand the causes and effects of all these phenomena, we need a much better grasp of Earth's complex, dynamic processes before, as, and after they occur. This will entail a significant philosophical and cultural change in the way we conduct our science. It will require a coordinated investment in a new mode of marine geoscience investigations: the establishment of long-term ocean observatories. Such observatories offer an essential means to observe interrelated processes over time and to fill in the rather extensive gaps in remote ocean regions where data on deep Earth structures and properties have never been collected.

While scientists have maintained observatories on land for centuries, the practice has not yet re-

ceived broad support in the oceans. But many national deep-water geoscience initiatives have recently embraced strategies involving seafloor observatories to investigate the earth, including the Ridge Inter-Disciplinary Global Experiments (RIDGE), the MARGINS study of rifted and convergent plate boundaries, the Ocean Seismic Network (OSN), and efforts with the eponymous names BOREHOLE and CABLE, which seek to take advantage of Ocean Drilling Program (ODP) boreholes and submarine cables for geosciences research. Since 1997, scientists involved in these initiatives have joined in

a planning effort supported by the National Science Foundation to lay the groundwork for a proposed longterm observatory program called Dynamics of Earth and **Ocean Systems** (DEOS). And this philosophy is also being embraced in other disciplines of ocean sciences, as



Observing dynamic global processes

Current and planned seafloor observatory efforts come in two flavors:

1) "Active Process" observatories are located where particular Earth systems are presently most active near the surface. Many of the best examples are at plate boundaries: at mid-ocean ridges, the settings of possibly the most complex interplay among tectonic, magmatic, hydrothermal, and biological processes on Earth, and at subduction zones, where tectonic and magmatic processes have great destructive impact on society. Because these plate tectonic boundaries occur almost exclusively beneath the seas, a seafloor observatory capability is imperative

> on both scientific and societal grounds.

2) "Global Imaging" observatories would provide "blanket" data coverage of the earth, collecting data from all the necessary places and angles to give us a "big-picture" perspective of our planet. Such a global network of observatories would allow us to fully image the interior of the earth and to provide a comprehensive view of processes that occur over very long time scales and over the entire globe. With 70 percent of the earth's surface under the oceans, global networks will never be complete without seafloor observatories.

Because these obser-



advantage of a retired trans-Pacific telephone cable.

Scientists at the Field Research Facility in Duck. North Carolina, use the Coastal Research Amphibious Buggy (CRAB) to deploy instruments for studies of the dynamic processes that shape beaches.



A prototype Argo float is tested in the Labrador Sea. Scientists hope to seed the oceans with 3,000 similar floats to measure oceanic conditions and transmit data to shore via satellite.



vatories open windows onto Earth processes that occur over expanses of both space and time, they are valuable for scientists specializing in many fields. Consequently, observatory networks can be located, configured, and used for multi-disciplinary studies to maximize the investment required to establish them.

A CORK (Circulation Obviation Retrofit Kit) sits in a seafloor borehole, measuring subseafloor fluid circulation processes that may affect earthquakes, ore formation, and subseafloor microbial communities. Although individual seafloor observatories may have different primary scientific goals, they share many common technological needs. To deploy and maintain long-term monitoring equipment in the remote and hostile seafloor environment, scientists will have to address several requirements. They will need to deliver long-term power to seafloor instruments, a link for data transmission from the seafloor to land (preferably in near real time), a means of remote command and control of seafloor instruments, and ways to facilitate deployment and retrieval of instruments for repair or refurbishment. Ocean scientists today do not customarily consider



these factors. They will have to reorient themselves intellectually and innovate technologically.

Different observatories for different missions

In a series of working group meetings in 1998 and 1999, DEOS developed a strategy to pursue two technologically distinct approaches to implement a national seafloor observatory capability: Observatories linked by submarine cables to land and the Internet. These include observatories opportunistically deployed, using retired telecommunications cables that may become available in areas of current scientific interest, such as the Hawaii-2 Observatory (H2O). (See article on page 6.) They also include deploying new cables to create observatories in a few selected locations where interesting Earth and ocean processes are most active and near to land. Examples include the Long-term Ecosystem Observatory (LEO-15, page 28), the planned Martha's Vineyard Observatory (page 31), and NEP-TUNE, the proposed North East Pacific Time-integrated Undersea Networked Experiments (page 10). Moored, buoyed observatories that provide power to seafloor instruments and a satellite communication link to land (see pages 12 and 17). These would require regular servicing and could be deployed in either of two ways: a) for long terms, to complete the distribution of global imaging observatories, or b) for moderate terms (up to a few years) in locations around the world where process-oriented problems can be investigated without a more extensive installation. Examples include experiments to examine processes that generate earthquakes (seismogenesis) in subduction settings, experiments in remote mid-ocean ridge locations, or experiments to investigate circulation and other physical processes that occur in the ocean.

Both buoyed and cabled technologies could be

used for "active-process" observatories. Cabled observatories would be appropriate for long-term installations at selected sites where high amounts of power are needed and large amounts of data are collected. Buoyed observatories would be suitable for shorter-term, less intensive two- to five-year studies. They could be used, for example, to compare processes that occur in hydrothermal vent areas at fast- and slow-spreading ridges, or to study seismogenesis at subduction zones. They would be the principal tool to create a global seismic-wave recording network to "image" Earth's interior (except in the few cases where stations could be accommodated on retired cables).

Coordinating international efforts

Any of the observatory types discussed above active process and global imaging, cabled and buoyed—may require deploying sensors beneath the seafloor, in the geologic formations where processes actually occur and/or where data quality is best. In many cases, DEOS seafloor observatories will include borehole components, such as CORKs

(Circulation Obviation Retrofit Kits, page 14), or the Ocean Seismic Network Ocean Bottom Observatory (see *Oceanus*, Vol. 41, No.1). Notably, the Ocean Drilling Program (ODP) highlights an initiative on Long-Term Monitoring of Geological Processes in its current long-range plan, and DEOS has established strong links to ODP.

DEOS goals also strongly mesh with ongoing international initiatives that require coordinated seafloor observatory capabilities. Prime examples include: the International Ridge (InterRidge) initiative for longterm monitoring of the northern Mid-Atlantic Ridge (MOMAR, or MOnitoring the MAR), international

servatories with real-time communications capabilities offer an unprecedented opportunity for public outreach and education at all levels. Real-time data links to the deep ocean will allow seafloor instruments to serve as virtual extensions of the Internet and to involve students and the public directly in real science—as it is happening. The public is considerably interested in the remote seafloor in its own right, as well as its potential for learning about life on other planetary bodies. Consequently, DEOS is developing an open data access policy, with plans to devote a significant portion of its budgets to making seafloor data accessible to the public and to educational institutions.

Launching a new observatory initiative

Though DEOS originated in the geoscience community, we eagerly seek to cooperate with all branches of oceanography that share the desire and need to invest in seafloor observatory technologies. In the short term, DEOS aims to achieve broad consensus in the marine geosciences community on the scientific goals and financial resources necessary to establish a formal DEOS research program. Stimulated partly by DEOS, the Ocean Studies Board of the National Research Council launched a study of "Seafloor Observatories: Challenges and Opportunities" and convened a workshop, sponsored by the National

Science Foundation, in January 2000, to assess
the scientific

community's interest.

With representatives

of all fields of ocean

and earth sciences,

as well as planetary

to launch the shortand long-term scien-

tific and technologi-

cal planning that will

be required, at both

national and interna-

tional levels, to create a pioneering re-

search program with

lasting scientific im-

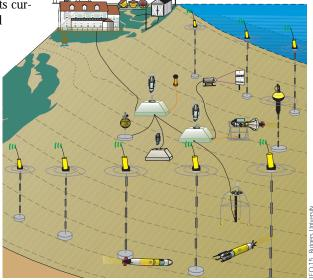
pact. We believe that

ocean observatories

are an essential and

exciting next step

exploration, we hope



Coastal observatories, like LEO-15 in New Jersey, are linked by submarine cable and augmented by robots, radar, and buoyed meteorological sensors.

MARGINS initiatives to understand seismogenic zones in subduction settings (SEIZE, or SEIsmogenic Zone Experiments), and International Ocean Network (ION) activities to coordinate global network observatory efforts.

Bringing ocean science to the public & students In addition to their scientific value, seafloor obthat will allow us to make a scientific quantum leap akin to the plate tectonics revolution. By gaining access to the depths, we can bring understanding of our planet to new heights.

Further information on DEOS, its working group reports, and links to its member initiatives can be found on the Internet at: vertigo.rsmas.miami.edu/deos.html.



A moored buoy observatory has meteorological sensors above the surface and a string of instruments extending into the deep.