# Joint Ocean Ice Study (JOIS) 2007 Cruise Report



Photo: Celine Gueguen

Report on the Oceanographic Research Conducted aboard the *CCGS Louis S. St-Laurent*, July 26 to August 31, 2007

Sarah Zimmermann, Jane Eert and Fiona McLaughlin Fisheries and Oceans Canada Institute of Ocean Sciences Sidney, B.C.

#### 1. OVERVIEW

The Joint Ocean Ice Study (JOIS) program is a component of Canada's International Polar Year. It is an observationally-driven climate study waters in the southern Canada Basin and includes the Beaufort Sea. Emphasis is on the study of the effects of climate variability and the changing properties of the Pacific and Atlantic waters within the Arctic. The ongoing study is a combination of the Joint Western Arctic Climate Study (JWACS), a collaboration between Fisheries and Oceans Canada (IOS) and the Japan Agency for Marine-Earth Science and Technology (JAMSTEC) scientists; and the Beaufort Gyre Exploration Project (BGEP), a collaboration between Fisheries and Oceans Canada (IOS) and Woods Hole Oceanographic Institution scientists. In 2007 JOIS also included ancillary programs carried out by researchers from the International Arctic Research Center in Fairbanks Alaska, University of Victoria, Laval University, Trent University and the University of Washington. In addition, a film crew from the Asahi Broadcasting Company of Japan were on board to document the research. Our research questions seek to:

- Understand the impacts of global change on the physical environment and
  corresponding biological responses by tracking and linking decadal scale
  perturbations in the Arctic atmosphere (e.g. Arctic Oscillation and Beaufort Gyre)
  to interannual basin-scale changes in water mass properties and their distribution,
  ocean circulation and biota distribution.
- Understand the impacts of global change on sea ice and other fresh water products by utilizing a suite of stable isotopes and geochemical markers to quantify freshwater components and investigate water mass pathways.
- Investigate physical processes such as thermohaline intrusions, ventilation, boundary currents and nutrient fluxes.

#### 2. CRUISE SUMMARY

This science program onboard the *CCGS Louis S St-Laurent* took place between 26<sup>th</sup> July and 31<sup>st</sup> August in the Canada Basin from the Mackenzie and Beaufort shelves out to 80°N. Full depth CTD casts with water samples were conducted, measuring biological, geochemical and physical properties of the seawater. The deployment of expendable temperature, salinity and current meter probes increased the spatial resolution of measurements. Moorings and ice-buoys were both serviced and deployed in the deep basin for daily time-series. Hourly ice observations were taken and on-ice surveys conducted. Zooplankton net tows, productivity studies, and sampling genetic material of microbes looked at the lower trophic levels. Underway measurements were made of the sea surface. A team from the Japanese Asahi Broadcasting Corporation was on board to make a documentary of the changing Arctic and the science being conducted.

New science and ship equipment were used this year, greatly benefiting the program. Of particular importance were the two container labs fabricated for use on the boatdeck, a fume hood installed in the main lab and the installation of a sea water loop system.

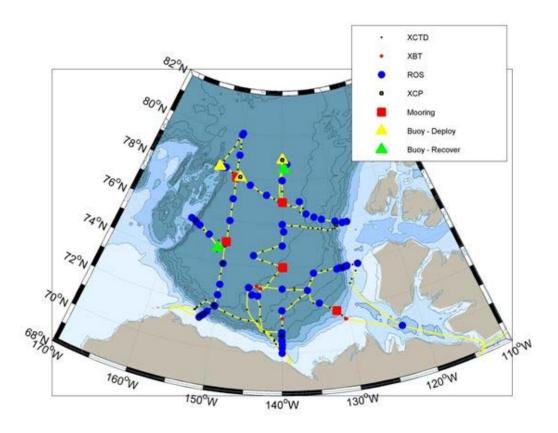


Figure 1. The cruise track for JOIS-2007 with science stations where physical and geochemical measurements were taken.

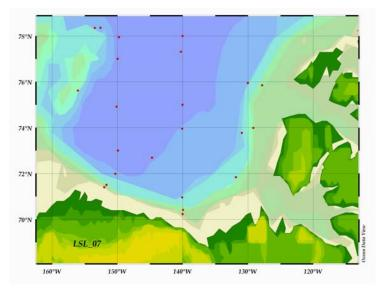


Figure 2. Location of the Vertical Net Tows for zooplankton.

## 3. PROGRAM COMPONENTS

Distance Covered: 9990km

#### Measurements:

- 107 CTD/Rosette Casts at 65 Stations
- Upper ocean current measurements from Acoustic Doppler Current Profiler during most CTD casts.
- 2195 Water Samples

At all stations: Salinity, Oxygen, Nutrients, Barium, O-18, Bacteria, Alkalinity, Colored Dissolved Organic Matter, Chlorophyll-a, C-13 At selected stations: I-129, Cs-137, Pu, Am, Particulate Organic Carbon, Total Suspended Sediments, Ammonium, Dissolved Inorganic Carbon, RNA, DNA, Urea, Biogenic Silica, HPLC and FISH.

- 5 Mooring Recoveries (4 deep basin, and 1 slope mooring)
- 4 Mooring Deployments (4 deep basin)
- 3 Ice Buoy Deployments

1 site with a single Ice Tethered Profiler (ITP)

1 multi-buoy site with an ITP, an Ice Mass Balance Buoy, and an Ice Heat-Flux Buoy

1 multi-buoy site with an ITP, an Ice Mass Balance Buoy, an Ice Heat-Flux Buoy, and a nearby ring of 3 GPS Buoys

- 2 Ice Buoy Recoveries
- 6 Casts at 4 stations for in-situ pumping, with up to four pumps attached to the wire per cast.
- Ice Observations

Hourly visual observations from bridge Opportunistic aerial observations during helicopter flights 5 on-ice surveys

- Underway data collection of ship's meteorological, depth, sea surface, and navigation sensors.
- 99 XCTD (expendable temperature, salinity and depth profiler) Casts typically to 1100m depth
- 10 XCP (expendable current profiler) Casts, maximum depth 1000 m
- 27 XBT (expendable temperature and depth profiler) Casts, maximum depth 2000m.
- 58 Shallow CTD SBE19+ casts hand lowered from FRC, ice and ship
- 48 Vertical Net Casts, typically to 100m depth, at 24 selected Rosette stations
- 104 Drift Bottles Deployed
- Documentary filming by Japan's Asahi Broadcasting Corporation

#### Other:

• Passenger transfer at Barrow for medical reasons

- Fuel (1000m³ litres) loading by barge near Herschel Island
- Transfer of science samples and equipment to the *CCGS Sir Wilfrid Laurier* at Kugluktuk

# 4. PROGRAM COMPONENT DESCRIPTIONS

4.1 Rosette/CTD Casts: Fiona
McLaughlin (IOS) PI, Sarah
Zimmermann and Jane Eert
The primary CTD system used on
board was a Seabird SBE9+ CTD configured
with a 24- position SBE-32 pylon and icestrengthened rosette frame with 10L Niskin
bottles fitted with internal stainless steel
springs. The data were collected real-time
using the SBE 11+ deckunit and computer
running Seasave Win32 V 5.37d acquisition
software. The CTD was set up with two
temperature sensors, two conductivity sensors,



Figure 3. Rosette deployment.

two oxygen sensors, fluorometer, transmissometer, altimeter, a bottom contact switch and surface reference PAR. Early on during the cruise the secondary oxygen failed and was replaced by a secondary transmissometer. Casts shallower than 1000m typically also had nitrate (ISUS) and PAR sensors.



Figure 4. Rosette sampling

On all rosette casts we sampled Salinity, Dissolved Oxygen, Nitrate (NO3), Silicate (SiO4), Phosphate (PO4), Chlorophyll-a (filtered at 0.7 µm with chlorophyll-a and phaeopigment values for each), Coloured Dissolved Organic Matter (CDOM), Alkalinity, Oxygen-18 isotope (O18), Barium, Bacteria and Carbon-13 isotope (C-13). On selected casts we sampled Cesium-137, Iodine-129, Plutonium, Americium, Ammonium, Particulate Organic Carbon (POC), Total Suspended Solids (TSS), Dissolved Inorganic Carbon (DIC), RNA, DNA, Urea, and Biogenic Silica.

For a typical cast, the CTD was powered on while still on the deck. The transmissometer(s) windows and nitrate

sensor window were wiped with deionized water soaked kimwipe or q-tip prior to each deployment. The PAR sensor was wiped periodically. The rosette package was lowered to

10m, the sensor pumps turned on and the package soaked for 3 minutes to equilibrate the oxygen sensor. The package was then raised to the surface and lowered at 30m/minute to 300m then at 60m/minute to within 15m of the ocean floor. After closing the first bottle at the bottom of the cast, the package was raised at 60m/minute then slowed to 30m/minute for the upper 400m. Bottles were closed on the upcast without changing the ascent speed with the thought that this will capture water with a uniform vertical offset

(approximately 1 m) instead of stopping the package for bottle closures which can result in variable 0 to 5m offsets, depending on the flow dynamics around the bottles. The bottle flushing around a stopped package is dependant on the ship rock and relative drift, which are both less favourable for bottle flushing when a ship is in ice.

Figure 5. Motoyo Itoh operating the CTD computer in the new container lab.

In the upper 400m, the sample depths were chosen to match a set of salinity values. During the downcast, the depths of the salinity values were noted so that on the upcast the bottle could be closed at the pre-determined depths.

The instrumented sheave (Brook Ocean Technology) readouts to the winch operator, CTD operator and bridge allowed all three to monitor cable out, wire angle and CTD depth.

The PAR sensor cable connection leaked at the sensor end. It was removed, the bulkhead connector replaced and reinstalled. The CTD's six-pin bulkhead connectors were replaced prior to the cruise with wet-pluggable connectors with great results. For the first time, this CTD was used on an Arctic cruise with no leaking connections to the CTD body. Unlike last year, we had less trouble with Niskin bottles not closing. The reason may be to that there was less grease falling off the wire onto the CTD frame and that the pylons had been serviced prior to the cruise.

The 107 CTD/Rosette cast location are listed in the appendix.

Sampling took place immediately after each cast in the heated rosette room. The order of sampling was fixed, based on sampling water most susceptible to temporal changes first. Dissolved Oxygen, Nutrients, Salinity, Chlorophyll-a and Ammonium were analysed on board. All other samples were prepared and stored for analysis on shore.



Figure 6. Oxygen analysis in the new temperature controlled container lab by Mary Steel



Figure 7. Nutrient analysis in the main lab by Linda White.

In conjunction with the CTD/Rosette Casts, an acoustic doppler current profiler (ADCP) measuring currents of the upper 60m and two backscatter transducers looking for layers of zooplankton were lowered over the side. The package was lowered by crane from the boatdeck to approximately 5m beneath the surface and left in place until the completion of the CTD cast.

# **4.2** Anthropogenic Radionuclide sampling: John Smith (BIO) PI, Rick Nelson (BIO)

Recent investigations have revealed that the Arctic Ocean is undergoing major changes in contaminant concentrations and rates of water circulation on time scales of the order of years (Carmack et al., 1995; 1997; Morison et al., 1998; Steele and Boyd, 1998). Results from icebreaker cruises in 1993-1995 in the Western Arctic Ocean indicate that a major thermohaline disturbance was underway, characterized by an increase in the transport and/or temperature of Atlantic water flowing into the Eurasian Basin and a corresponding increase in flow past the Lomonosov Ridge into the Canada Basin (McLaughlin et al., 1996; Carmack et al., 1997; Swift et al., 1997). This direct intrusion of water from the North Atlantic along the continental margin of the Eurasian Basin into the Canada Basin is also carrying elevated inventories of the radioactive tracers, <sup>129</sup>I and <sup>137</sup>Cs, which during the past 30 years have been released in large quantities from the nuclear fuel reprocessing plants at Sellafield, UK and La Hague, France, which discharge into the Irish Sea and English Channel, respectively. Changes in the reprocessing plant release rates of <sup>129</sup>I and <sup>137</sup>Cs are propagated through the Norwegian and Atlantic Coastal Currents into the marginal seas and interior of the Arctic Ocean on time scales of 4–5 years (Livingston, 1988; Smith et al., 1990; Kershaw and Baxter, 1995) and measurements of these signals can be used to constrain water circulation time-scales throughout the Arctic Ocean (Smith et al., 1998). There are two basic tracer applications of these radionuclides in the Arctic Ocean: (1) measurements of <sup>129</sup>I and <sup>137</sup>Cs, separately provide evidence for Atlantic-origin water labeled by discharges from European reprocessing plants; and (2) measurements of <sup>129</sup>I and <sup>137</sup>Cs, together can be used to identify a given year of transport through the Norwegian Coastal Current (NCC) thereby permitting the determination of a transit time from the NCC to the sampling location (Smith et al., 1998).

#### *Methods:*

Samples were collected from 13 stations for <sup>129</sup>I (1 liter), 8 stations <sup>137</sup>Cs (40 liters) and 2 stations Pu/AM (80 liters). For <sup>129</sup>I, one liter samples were collected from selected depths (see attached spreadsheet) stored and returned to the laboratory analysis by Accelerator Mass spectrometry. Thirteen stations were sampled and 179 samples were collected. For <sup>137</sup>Cs, forty liter samples were collected at selected depths and <sup>137</sup> Cs was concentrated on 5 gram columns of KCFC coated silica gel. The KCFC was dried and returned to the laboratory for analysis. <sup>137</sup> Cs is determined using Gamma Spectrometry with HPGE detectors. Eight stations were sampled and 48 samples were collected. For Pu/Am, eighty liter samples were collected at selected depths for Pu/Am analysis. Pu/Am was precipitated from 80 liters with FeCl<sub>3</sub> at pH 8-10. The ppt was transferred to 1 liter nalgene bottles and transported to the laboratory for analysis. The Pu

and Am are separated by ion exchange, platted on nickel disks and activities are determined using alpha spectrometry. Two stations were sampled and 14 samples were collected

# **4.3 Dissolved organic carbon and colored dissolved organic matter in the Arctic Ocean:** Céline Guéguen (Trent University) PI

## Background

Dissolved organic carbon is (DOC) is an important component in global carbon budgets and marine carbon cycling. A portion of the total DOC pool, which absorbs lights in the UV and visible ranges, is referred to chromophoric (or colored) dissolved organic matter (CDOM). Recent studies have shown that CDOM may play an important role in radiative transfer of light in the ocean and remote sensing of primary production. Major sources of CDOM in the ocean are mostly from terrestrially derived humic substances from river runoff, especially in coastal regions, diagenetic processes in shelf sediment and phytoplankton production. In addition to tracing DOC concentrations in the water column, CDOM can be used as a potential tracer in water mass mixing, especially in the Arctic Ocean where there is a large share of global river discharge and terrigenous DOC. However, characteristics of CDOM and its distribution in the Arctic Ocean are poorly understood.

# *Objectives*

- 1) To characterize the nature and origin of organic matter in the cold halocline
- 2) To assess the spatial distribution of DOC and CDOM in the Canadian Basin
- 3) To evaluate the potential of CDOM as water mass tracer (e.g. Pacific Summer Water vs. Atlantic Water) and to better understand the dynamic cycling of organic carbon in the Arctic Ocean
- 4) To investigate the nature and composition of DOM in multi-year ice in relation with seawater.

#### Method

680 seawater samples were collected at 12 depths (1000, 800, 500, Tpmax, 34.4, 34.0, 33.1, 32.9, 32.3, Chla, 20, 5) and 61 stations. Briefly, seawater was filtered on a precombusted glass fiber filter (GF/F, Whatman). Aliquots of filtrate were then sampled for DOC and CDOM analysis. DOC samples were immediately frozen whereas CDOM were stored in the dark at 4°C. DOC concentrations will be measured on a TOC analyzer whereas the optical properties of CDOM will be investigated by absorbance and fluorescence spectroscopy. Three-dimensional fluorescence (3D-EEM) will be performed on selected samples to identify the main fluorophore moieties in relation with water mass origin.

Four ice cores and 12 melt pond waters were collected at 4 ice stations in collaboration with Jenny Hutchings (IARC, UAF). Ice temperature was measured directly on the field every 10 cm. Salinity, nutrients and chlorophyll of melted cores were measured onboard whereas DOC and CDOM will be measured at Trent University.

## 4.4 Studies continuing from prior leg: Canada's Three Oceans Program

Please see the Canada's Three Oceans Cruise Report for descriptions of the following three programs:

DNA and RNA sampling - Connie Lovejoy's lab (Connie Lovejoy, Karen Scarcella and Emilie Didierjean).

Phytoplankton Productivity and Nutrient Dynamics in Surface Waters of the Western Canadian Arctic-Diana Varela and Ian Wrohan (University of Victoria)

HPLC Pigments and Bacteria- Bill Li Bedford Institute of Oceanography.

# **4.5 Vertical Net Tows:** John Nelson (IOS) and Russ Hopcroft (UA) PIs

Zooplankton sampling was performed using a modified Bongo net system. Two large bongo hoops were fitted with coarse mesh nets of 150 $\mu$ m and 236 $\mu$ m. A second set of smaller hoops were fitted perpendicular to the large hoops. These smaller hoops were fitted with finer 53 $\mu$ m mesh nets. The four nets were fitted with unidirectional flowmeters which measure the amount of water flowing through the hoops. Between cast the nets were stored on the foredeck in a box, built by the ship specifically to accommodate the bongo net.



Figure 8. Zooplankton nets

Two casts, typically to 100m were performed per station to collect enough samples for identification, DNA analysis and biomass measurements. Samples from the first cast were preserved in formalin with samples from the nets with  $53\mu$ m-sized mesh combined to form one sample. From the second cast, the samples from the nets with 236 $\mu$ m mesh and combined nets of  $53\mu$ m mesh were preserved in 95% ethanol. The sample from the net with 150 $\mu$ m mesh was washed with 4% ammonium formate and dried at  $50^{\circ}$ C for 24 hours for biomass measurements. 48 casts were performed at 24 stations. Locations are listed in the appendix.

**4.6 XCTD, XBT and XCP Casts:** Koji Shimada, Motoyo Itoh (JAMSTEC), F. McLaughlin, E. Carmack (IOS) PIs

#### **XCTD**

XCTD (expendable conductivity, temperature and depth profiler, Tsurumi-Seiki Co., Ltd.) probes were deployed into the ocean off the stern of the ship using a hand launcher LM-3A (Tsurumi-Seiki Co., Ltd.). The probes made vertical profiles of temperature and salinity to the bottom or a depth of 1100 m, whichever was shallower. The data were communicated back to a shipboard computer via a digital data converter MK-130 (Tsurumi-Seiki Co., Ltd.) connected to the probe by a fine copper wire which breaks when the probe reaches its maximum depth.

According to the manufacturer's nominal specifications, the range and accuracy of parameters measured by the XCTD are as follows;

Parameter Range Accuracy Conductivity  $0 \sim 60 \text{ [mS/cm]}$  +/- 0.03 [mS/cm] Temperature  $-2 \sim 35 \text{ [deg-C]}$  +/- 0.02 [deg-C] Depth  $0 \sim 1000 \text{ [m]}$  5 [m] or 2 [%] (either of them is major)

In this cruise, 99 XCTDs were successfully launched. Only 2 XCTD failed. In open water the probe was launched while the ship steamed at 12 knts. In heavy ice, the ship stopped before deployment due to the fragility of the conducting wire.

#### XBT

XBT (expendable bathy thermograph, Sippican Ltd.) T-5 probes were deployed into the ocean off the stern of the ship using the same method, equipment and software as the XCTDs. The probes made vertical profiles of temperature to the bottom or a depth of 2000 m, whichever was shallower. In open water the probe was launched while the ship steamed at 6 knts. In heavy ice, the ship stopped before deployment due to the fragility of the conducting wire.

In this cruise, 27 XBT probes were successfully launched. The failure rate was high, with approximately 50% failed probes, although this was not unexpected as the probes are approximately 20 years old and well past their expiration date.

#### **XCP**

10 Expendable Current Profilers, manufactured by Lockheed Martin were deployed for Jamie Morison, University of Washington, from the stern of the ship, the ice and from the FRC. The probe was launched along with a transmitter that is activated after contact with water. After a 40 second wait the probe was released and transmitted data to a handheld receiver via a radio link. The probe measured to a maximum depth of 1500m. Due to the disturbance in magnetic field caused by the ship, the probe was launched while the ship had a slight amount of way on so there would be some distance between the probe's compass and the ship. Another issue was that due to the minimal waves or the cold temperature, the probe would stick in its case and not deploy. The

ideal launching conditions were from the ice or the FRC where the probe could be shaken lose if necessary.

The deployment locations for the XCTD, XBT and XCP are listed in the appendix.

**4.7** Beaufort Gyre Observing System (BGOS), Moorings, Buoys and Pump Casts: Andrey Proshutinsky (WHOI) PI BGOS, Tim Eglinton (WHOI) PI Particle flux, Rick Krishfield, Kris Newhall, Jim Dunn, Steve Manganini, and Luc Rainville

As part of the Beaufort Gyre Observing System (BGOS; <a href="http://www.whoi.edu/beaufortgyre">http://www.whoi.edu/beaufortgyre</a>), four bottom-tethered moorings (which were deployed in August 2006) were recovered, data was retrieved from the instruments, refurbished, and were redeployed at the same locations in August 2007 from the *CCGS Louis S. St. Laurent* during the JOIS 2007 Expedition. In addition, three Ice-Tethered Profiler (ITP; <a href="http://www.whoi.edu/itp">http://www.whoi.edu/itp</a>) buoys were deployed, two in combination with Ice Mass Balance (IMB) and Arctic Ocean Flux Buoys (AOFB). Two previously deployed ITPs were also recovered.

Table 1. Summary of BGOS 2007 field operations.

Mooring	Depth	2006	2007	2007	2007
Designation	(m)	Location	Recovery	Deployment	Location
BGOS-A	3825	74° 59.975'N	6-Aug	9-Aug	74° 59.945'N
		149° 59.978'W	14:05 UTC	4:12 UTC	149° 59.936'W
BGOS-B	3821	77° 59.6811'N	10-Aug	13-Aug	77° 59.662'N
		149° 58.105'W	15:20 UTC	18:52 UTC	149° 58.167'W
BGOS-C	3722	76° 59.802'N	15-Aug	18-Aug	76° 59.757'N
		139° 55.026'W	16:11 UTC	17:54 UTC	139° 54.321'W
BGOS-D	3518	74° 0.063'N	22-Aug	23-Aug	74° 0.037'N
		139° 59.480'W	18:45 UTC	19:14 UTC	139° 54.989'W
ITP1			8-Aug		74° 40'N
			19:00 UTC		151° 21'W
ITP8				11-Aug	78° 21' N
				22:00 UTC	154° 1' W
ITP13/IMB/AOFB				13-Aug	78° 1'N
				23:15 UTC	149° 12'W
ITP18/IMB/AOFB				16-Aug	78° 56'N
				20:45 UTC	139° 58'W
ITP4			17-Aug		78° 30'N

The mooring deployment and recovery operations were conducted from the foredeck using a dual capstan winch as described in WHOI Technical Report 2005-05 (Kemp et al., 2005). Before each recovery, an hour long precision acoustic survey was performed using a release deck unit connected to the ship's transducer in order to fix the mooring location to within ~20 m. When possible, the mooring top transponder (located beneath the sphere at about 45 m) was interrogated to locate the top of the mooring instead of the deep releases. However, effective communications with the top transponder were only available for two of the four moorings (B and D). Regardless, in every instance, the sphere surfaced in the open working pond created by the icebreaking and maneuvering skills of the Captain and officers.

All of the mooring recovery and deployment operations were conducted without incident. The actual recovery operations varied from between 2.25 and 3.5 hours. In every case, sometime after recovery of the MMP, the mooring wire was cut due to excessive tension, and the remainder of the mooring was recovered by retrieving the backup flotation and hauling in the rest of the instrumentation from the bottom. The deployment operations normally entailed an hour of deck preparation once on site, followed by a 3 to 4.75 hour anchor first deployment. Extra instrumentation on mooring A (3 sediment traps) and mooring D (devices clamped to a deep segment of the wire) added time to the operations.

Complete year long data sets with good data were recovered from nearly all instruments (3 out of 4 MMPs, and 4 out of 4 ULSs and BPRs). However, the MMP on Mooring A appears to have profiled for half of the year, and then the flash card memory became corrupted. The card will be hand carried back, and sent out to recover as much of the half year data set as possible. In addition, the ADCP on Mooring D exhausted its battery after 10 months.

Buoy operations consisted of the deployment of one ITP on a 3.5 m thick icefloe (ITP8), and two other ITPs (ITP13 and ITP18) deployed with IMBs and AOFBs to constitute Ice-Based Observatories (IBOs). The deployment operations were conducted according to procedures described in a WHOI Technical Report in press (Newhall et al., 2007). The IBOs were installed on 3.0 m icefloes. The deployment operations took about 6-7 hours each including the time to reconnaissance and drill holes in selected ice floes to determine the appropriate sites. Ice analyses and handheld CTD and XCP casts were also performed by others in the science party, while the ITP deployment operations took place. As of this writing, all of the buoys are functioning completely and sending good data back to their respective bases.

Furthermore, two previously deployed ITPs were recovered. ITP1 was deployed in 2005, and ITP4 was deployed in 2006 also as part of BGOS operations on the *CCGS Louis S. St. Laurent*. Based on information obtained during an unsuccessful ITP recovery

operation last year (ITP3), a special motorized block apparatus was brought to haul the mooring after cutting the ice around the buoy with a hot water drill apparatus and removing the ice with chainsaws. Each recovery operation took about 5 hours. ITP1 had successfully transmitted 2042 profiles and completed its mission and was recovered for engineering redevelopment purposes, while ITP4 had trouble with the inductive modem circuit so information from the profiling unit was not being relayed to shore. Upon recovery 698 good profiles spanning the full year were retrieved from ITP4.

In addition to the mooring and buoy deployments and recoveries, 6 large volume pumping (LVP) stations were performed from the foredeck hydro wire to obtain suspended particles at multiple depths. The data will be used in conjunction with the sediment traps deployed on the moorings this year to understand particle fluxes through the water column. A summary of the LVP stations is included in the worksheet "BGFE LVP information Aug 2007.xls", and the sediment trap schedules are listed below.

**Table 2. BGOS 2007 Sediment Trap Information** 

				Start Date	Close Date
Moorin	Sediment Tra	p		Local Time*	Local Time*
g					
Locatio	trap depth (m	, .	Sediment Trap	Mm/dd/yy	mm/dd/yy
n	(approximate	)	S/N	hh:mm	hh:mm
BGFE-	2050	upper trap	ML 12024-02	8/10/07 1:00	8/1/08 1:00
Α					
BGFE-	3100	middle trap	ML 11649-06	8/10/07 1:00	8/1/08 1:00
Α		•			
BGFE-	3745	deep trap	ML 11649-02	8/10/07 1:00	8/1/08 1:00
A					5, 7, 55
BGFE-	3000	deep trap	ML 12024-01	8/15/07 1:00	8/7/08 1:00
В	0000	acopap		0, 10, 01 1100	0,1,00
BGFE-	3000	deep trap	ML 11649-04	8/21/07 1:00	8/10/08 1:00
C	3000	accp trap	IVIL 11043 04	0/21/07 1.00	0/10/00 1.00
•	2000	doon tron	MI 44C40 00	0/00/07 4.00	0/40/00 4.00
BGFE-	3000	deep trap	ML 11649-03	8/28/07 1:00	8/12/08 1:00
D					

<sup>\*</sup> GMT = Local Time+ 6hrs

Also, four 700 m casts were conducted using the foredeck hydro wire with a Nortek Aquadopp and a RD Instrument DVS Acoustic Doppler Current Profilers (ADCPs) mounted horizontally to test their performance in the clear Arctic waters. The units are being evaluated to determine whether they could be integrated on future ITPs to obtain current measurements.

Information on the additional instruments deployed on Mooring D, description of aerosol optical measurements, and hand held CTD casts are described in "Cruise Report Rainville.doc." Dispatches of all aspects of the cruise work were also posted daily by Luc on the BGOS website at:

http://www.whoi.edu/beaufortgyre/dispatch2007/index2007.html, and on the ship's

public drive. Additional photos are also on the ship's public drive under the BGOS directory.

.



Figure 10. Mooring Operation



**Figure 11. ITP Deployment** (photo Luc Rainville)

# **4.8 CABOS Mooring Recovery:** I. Polyakov (IARC) PI, Mike Demspey

The Canadian Basin Observation System (CABOS) mooring has been deployed by on Institute of Ocean Sciences (IOS) Arctic cruises on behalf of the University of Alaska Fairbanks International Arctic Research Center (IARC) since 2003. The location of the mooring has varied due to ice conditions but has been continuously placed to monitor the flow of Atlantic water around the south east slope of the Canada Basin. The mooring is part of a string of moorings deployed by IARC to observe the movement of Atlantic water through the Arctic and measure the heat flux to upper waters. The Nansen/Amundsen Basin Observation System (NABOS) consists of a series of McLane Moored Profiler and conventional moorings located around the self break of the Laptev Sea. The CABOS mooring provides complementary data in the Canada Basin for this array. In 2007 it was decided to recover but not re-deploy the CABOS mooring in order to concentrate equipment resources in the Laptev Sea.

Table 1. 2007 Operations, CABOS mooring

Investigator	Recovery Depth (m)	Recovery  Location	Recovery Time (UTC)	Deployment Depth (m)	Deployment Location	Deployment Time (UTC)
UAF/IARC  I. Polyakov	1111	71 49.688'N 131 45.624' W	29-Aug 07 0205 (UTC)	Not re- deployed	Not re- deployed	Not re- deployed

The two acoustic releases were checked to see which one actually released. Contrary to what was originally suspected, the mooring was released by the first unit. Release 28388 was however hung up on a small burr on the release toggle and with a little effort on deck it dropped the link.

After the deck and equipment was cleaned up, the MMP 11474 was connected to a PC and the data checked. 350 record sets of similar size indicated that the profiler had worked for the whole period. The MMP clock was compared to GPS time and was found to be 26 minutes 42 seconds fast. (MMP clocks typically are 20 -30 minutes fast aver a year long deployment). Once opened and the PCMCIA memory card copied, it was verified that the profiler appeared to work well even during the recovery (last record 1846 local time).

Later analysis by Rick Krishfield of WHOI checked the whole data record using WHOI's MatLab tools. The MMP appeared to be nearly perfectly ballasted and apart from a couple of profiles where the profiler was momentarily stuck, all the records appear good.

TheSBE37 Microcat s/n 2368 was also connected to a PC and the memory checked. The Microcat clock was 3 minutes 7 seconds fast compared to GPS time. 33538 records had been recorded.

The recovery, the CABOS 2006 mooring was accomplished quickly with the help of many others. The assistance of a trained and motivated LSSL deck crew and bosun Bob Taylor was much appreciated. Also the station keeping of the ship during recovery and deployment was excellent. Many thanks to Rick Krishfield Kris Newhall and Jim Dunne of WHOI for their help on deck and for the use of their Lebus dual capstan traction winch. Also many thanks to Rick Krishfield for downloading the instruments and conducting the preliminary data analysis.

# **4.9 Ice Observations:** Jennifer Hutchings (IARC) PI, Alice Orlich

Ice observations recording during the Louis S. St. Laurent 2007-20 cruise will provide detailed information for the interpretation of satellite imagery of the ice pack. Our objective was to identify the major sea ice zones in the Beaufort Sea and determine the types and state of ice in these zones. This information will be used to support a joint drifting-buoy, RADARSAT SAR, field and modelling campaign to investigate sea ice dynamics in the Beaufort Sea during winter 2006 to spring 2008. The project, "Sea ice tide-inertial interaction: Observations and Modelling" is funded by the National Science Foundation, with PIs Jenny Hutchings and Bill Hibler. The observations from this cruise will also support a field project "Detailed investigation of the dynamic component of the sea ice mass balance" performed spring 2007, with PIs Jenny Hutchings, Jackie Richter-Menge and Cathy Geiger. We anticipate that the observations will be useful for investigating the evolution of the ice cover over the last two years when used in conjunction with satellite and buoy data.

## **Observations from Bridge**

Every hour, while the ship was steaming and light conditions allowed, an observation of ice conditions was recorded. Each observation was made from the bridge, and photos were taken from the monkey island to document ice regions. These are available on request from Jennifer Hutchings.

A combination of ASPECT (Worby & Alison 1999), Standard Russian and Canadian Ice Service codes were used to describe ice conditions. During each observation period we estimated the total ice coverage within 3km of the ship (when visibility allowed), the types of ice present and the state of open water. For each ice type we estimate the coverage of that type, thickness, flow type, topography, sediment coverage, algae presence, snow type, snow thickness and stage of melt. There was space for detailed observations of three ice types (primary, secondary and tertiary) in the log sheets. We also recorded the codes for any other types of ice present that was at lower concentration than the three main types. We recorded basic meteorological phenomena of cloud coverage and type, visibility and precipitation.

# **Webcam Imagery**

Two cameras were installed on the monkey island. Back on land, we will investigate whether the images from the cameras are useful for mapping ice types and concentration by an ice expert who does not attend the cruise. My inclination is that a lot of information is lost by the cameras, as they can not provide  $360^{\circ}$  vision, and can not be focused on a variety of ice features as the human eye can.

Camera 1 pointed forward on the port side of the ship, and took an image every 10 minutes. This provided a wide field view of the ice pack the ship was heading into. The second camera was trained on the "ice thickness pole" to observed overturning ice. In order to get a representative sample of overturned ice, this camera took pictures every 10 seconds. Both cameras were linked into the ship's local area network (LAN), and images can be stored on any computer on this LAN that is running an FTP server. The NOAA server will be used in future for image storage. On this cruise Jenny Hutchings downloaded the images directly to my laptop. Anyone who is interested in these may contact Jenny.

We had a couple of small issues in setting up the camera system. First, the image size needs to be not too large, as the ships LAN can not support large file transfer. We found that images over 100 kbytes would become pixilated in file transfer. Second the netcam cameras do not have a small enough aperture for bright summer time pack ice photos. Hence most images from camera 1 are slightly blurry as they were over exposed. The fix to this problem would be a filter on the webcam lens.

#### **Aerial Ice Observations**

At various times during the cruise we had the opportunity to observe the ice cover from helicopter. In flying conditions when visibility was good, and the helicopter could travel at an altitude of 2000 feet, these flights were very helpful in extrapolating ship based observations to the wider field. During flights, notes were taken of ice coverage,

distribution of types and state of melt. Photographs were taken as a record of ice conditions.

During future cruises it would be advantageous to have a camera mounted on the helicopter, pointing downwards with a coincident record of geodetic location and altitude. This could provide a record of ice conditions that could be used to estimate scale of features on the ice and would not take up a seat on the helicopter. The camera which has been used on the Louis helicopter was designed to mount in the cargo hold, and can only be used when there is no load in the hold. This is not an optimal situation for the work we do. It would be better to design a camera that is affixed to the exterior of the helicopter. However, this will require extensive flight testing.

#### **Ice Stations**



Figure 12. Ice sampling by Celine Gueguen and Alice Orlich (photo J Hutchngs)

Transects of ice thickness, snow depth and melt pond depth can provide additional information about ice conditions that is not possible to gauge with shipboard methods. Ice cores were taken to provide temperature and salinity profiles through the ice. We had two objectives for ice station work: (1) to determine the mean level ice thickness and variability at point locations during the cruise, and (2) to investigate surface melt conditions and to provide information about the progress of this summers melt. An important component of our ice station work was to compliment the deployment of a

cluster of three ice drifting buoys that will monitor ice deformation (the IARC GPS drifters) around an Ice Mass Balance Buoy (in collaboration with Cold Regions Research and Engineering Laboratory and Woods Hole Institute) that will monitor the thermodynamic evolution of the multi-year ice in the center of the buoys array.

Table 1: Measurements and samples at each ice stations.

Ice Statio n	Date	Lat (N)	Lon (W)	# Cores	# thickness	Thicknes s transects	Melt Pond Depths	Other Samples
1	9-Aug 11-	74 40	151 21	1	8	1	no	none melt pond
2	Aug 13-	78 21	154 02	2	7	1	no	temp Celine: Melt
3	Aug 16-	78 11	150 05	2	20	1	yes	pond Celine: Melt
4	Aug 17-	78 56	139 58	2	11	2	yes	pond
5	Aug	78 30	139 29	1	30	4	yes	Biota

# **Sampling Dirty Ice**

During the two legs between (76 09N, 133 03W), (75 49N, 127 08W) and (75 42N, 133 18W) dirty ice was recorded during each observation period. Arial estimates of the amount of ice affected were 1/10 during the helicopter flight on August 20<sup>th</sup>. We collected samples from two dirty ice floes on August 20<sup>th</sup> at 75 46N, 129 51W using the ship's zodiac.

# **GPS Buoy Deployment**

The deployment of a GPS buoy ice deformation array was successfully completed. This buoy array will monitor pack ice strain rate of a 10mile square region which includes autonomous buoy site with Ice Mass Balance Buoy. The three IARC GPS drifters provide GPS position with 10 minute frequency.

On August 13<sup>th</sup>, 3 ice drifting GPS buoys were deployed in a 10 mile side square with an Ice Tethered Profiler, Ice Mass Balance Buoy and Heat Flux Buoy joint site comprising one corner of the square. The region of deployment, around 78N 150W, was covered with greater than 90% multi-year and young multi-year ice. All ice in the region was in an advanced stage of melt. In fact, there were relatively few multi-year floes without thaw holes to choose for deployment sites.

All buoys were placed on the most substantial multiyear floes we could find within one mile of the planned deployment location. It took 1 1/2 hours to deploy the array, roughly ½ hour per buoy. We spent 15-25 minutes on the ice at each buoy site, drilling two holes to measure ice thickness and anchor the buoy.

Table 1: Deployment locations of buoys in deformation array, with depth and freeboard of holes drilled to anchor each buoy.

Buoy ARGOS ID	Relative location	latitude	longitude	depth (cm)	freeboard (cm)
53538	North West	78 10.363	149 59.603	356	40
				>400	
IMB/ITP	South East	77 59.99	149 08.761	235	42
				239	44
53537	North East	78 10.527	149 10.428	287	31
				270	28
53526	South West	77 58.380	150 00.883	271	47
				268	46

4.9 Underway Measurements: Svein Vagle (IOS) PI

# Seawater Loop

A seawater loop system, drawing seawater from below the ship's hull to the main lab ("aft lab") was installed for the 2007 field season. This system allows measurements to be made of the sea surface water without having to stop the ship for sampling. The water is as uncontaminated as possible coming directly from outside of the hull through stainless steel piping without recirculation in a sea-chest. The flow rate is controlled for systematic measurements, and allows for continuous autonomous sampling. Measurements were taken by installing sensors in-line, and by diverting water through a manifold to run through various sensors.

Autonomous measurements were made using:

- SBE38: Temperature. Sensor was installed in-line, approximately 4m from pump at intake. This is the closest measurement to actual sea-temperature.
- SBE21 Seacat Thermosalinograph: Temperature and Conductivity.
   5 second sample rate, run off the manifold in the main lab (Eddy Carmack, DFO)
- Blue Cooler: Total gas (Gas Tension Device), Oxygen.
   15 (?) second sample rate, run off the manifold in the main lab (Svein Vagle, DFO)
- Black Box: Methane, Oxygen, pCO2.
   Hourly sample, run off the manifold in the main lab (Patricia Ramlal, DFO)

Part of the system, but not attached to the seawater loop:

• SBE48: Temperature was also measured through the hull using a temperature sensor mounted on the ship's hull, inside, aft of the pump approximately 15m, starboard side.

Discreet Water Samples drawn for analyses on other instruments

• Salinity, Barium, O-18, Alkalinity

#### Other

• Water was taken from the manifold to the hangertop by approximately 50m of garden hose to support an incubation study requiring sea surface water temperature.



Figure 13. Seawater loop system providing uncontaminated seawater from 9m depth to the science lab for underway measurements.



Figure 14. Pump for seawater loop at intake in engine room.

The seawater loop was operational beginning July 16<sup>th</sup> after the installation of pump, plumbing, manifold, variable flow control that uses feedback between the main lab and the pump, 3 flow control valves, and finally the science instruments. Some of the instruments were self-contained; others were connected to a single data storage computer. The data storage computer provided a means to pass ship's GPS

for integration into sensor files, to pass the SBE38 data from the engine room to the TSG instrument, and to pass the TSG and SBE48 data to the ship's data collection system (SCS).

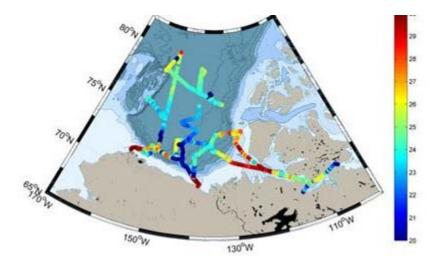


Figure 15. Underway sea surface salinity.

#### SCS Data Collection System

The ship uses the Shipboard Computer System (SCS) written by the National Oceanographic and Atmospheric Administration (NOAA), to collect and archive underway measurements. This system takes data arriving via the ship's network (LAN) in variable formats and time intervals and stores it in a uniform ASCII format that includes a time stamp. Data saved in this format can be easily accessed by other programs or displayed using the SCS software.

The SCS system on a shipboard computer called the "NOAA server" collects:

- Location from the ship's GPS (GPGGA and GPRMC sentences)
- Heading from the ship's gyro (HEHDT sentences)
- Depth sounding from the ship's Knudsen sounder (SDDBT sentences)
- Air temperature, apparent wind speed, apparent and relative wind direction, barometric pressure, relative humidity, and apparent wind gusts from the ship's AVOS weather data system (AVRTE sentences). SCS derives true wind speed.
- Sea surface temperature and salinity from the ship's SBE 21 and SBE38 thermosalinograph
- Sea surface temperature from the SBE48 hull mounted temperature sensor
- SCS derives speed over ground and course over ground

The RAW files were set to contain a day's worth of data, restarting around midnight. The ACO and LAB files grew until they wee moved out of the datalog/compress directory for archiving.

We were still experiencing some problems this year with the system losing data strings due to communication errors, sensor reconfigurations or sensors having stopped. The SCS system required regular checks to confirm data was being collected, requiring stopping and restarting the software to solve the majority of communication problems.

# 4.10 Drift-Bottle Deployments: Eddy Carmack (IOS) PI



Figure 16. Drifter deployment by Steve Romaine (photo Paul Galipeau)

Numbered bottles with messages inside were tossed over the side, typically with each CTD cast. In two years we expect to start hearing back as people find these bottles washed up on shore. From the returned information, the starting and ending positions, probable route and a maximum transit time can be determined.

Two sets of bottles were tossed. The first set was a put together by Bonita Leblanc, an 8<sup>th</sup> grade student, for a school science fair project. She chose toss locations throughout

the ship's transit from Dartmouth NS into the Canada Basin. The second set was put together by Helen Drost to fill in around Bonita's toss locations. Empty bottles were donated by Sleeman Breweries Ltd. and Labatt Breweries.

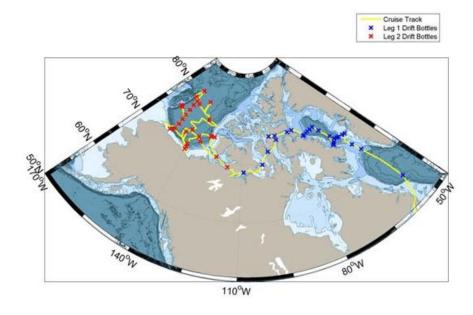


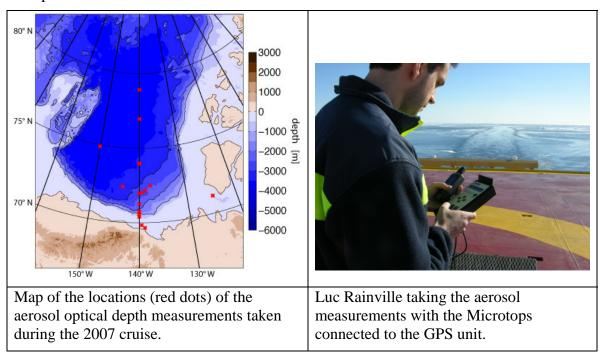
Figure 17. Drift bottle locations. Red x marks deployment locations during the JOIS cruise.

# 4.11 Opportunistic Study

Aerosol optical depth measurements (Luc Rainville, WHOI)

During the cruise, Luc Rainville made aerosol optical depth measurements for Alexander Smirnov (Goddard Earth Sciences and Technology Center, University of Maryland, Baltimore County, asmirnov@aeronet.gsfc.nasa.gov). Dr. Smirnov provided me with a hand-held sunphotometer (Microtops II) that was used to acquire 152 solar scans. This instrument is specifically designed to measure columnar optical depth and water vapor content. To obtain the time and position of the measurements, the sunphotometer was connected to a hand-held GPS. The measurements were made only when the sun disk was completely free of clouds or fog.

Those measurements are important for several reasons: lack of knowledge on aerosol optical properties over the oceans; satellite remote sensing validation needs them; global aerosol transport models need the data; radiative forcing computations. We expect very little or no aerosol in the Arctic, but this is the first time direct measurements were taken from the Arctic Ocean. Filling the data gaps is the major point. Verifying the satellite aerosol estimates in the Arctic is crucial. These measurements will be important for comparison in the future.



## Upper Ocean CTD casts using a SBE19Plus: Fiona McLaughlin (IOS) PI

Jennifer Jackson (UBC) and Luc Rainville collected 58 CTD profiles of the upper ocean were recorded using a small SBE19+ from the zodiac, the ship, and the ice. These measurements were conducted to measure spatial variability in the near-surface temperature and salinity and asses the ship's mixing of the upper water column.

# 5. COMMENTS ON OPERATION

# 5.1 Ice conditions

Ice thickness was greatest in the northeast and parts of the southeast region of our study area. Ice was light in the northwest region, likely an effect of the polynya in the area to the south the year before. At the start of the cruise the ice was far enough off Banks Island to begin our sampling there and carried on in a clockwise path around the Canada Basin.

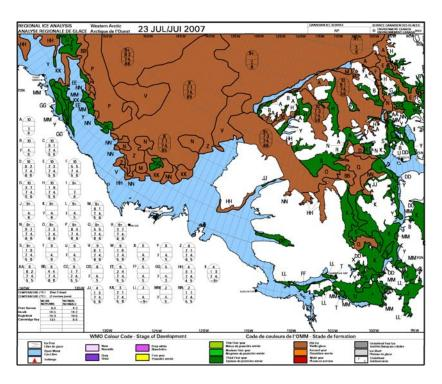


Figure 18. Ice concentration at the start of the program

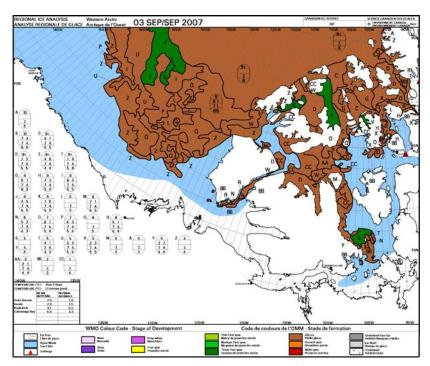


Figure 19. Ice concentration at the end of the program

# **5.2** Planned activities that were not completed

All objectives were met.

# 5.3 Ship improvements completed for 2007

Items critical for this year's Canada's Three Oceans and JOIS-2007 programs were addressed as well as other improvements made possible with funding for the International Polar Year. Some of the highlighted outcomes of last winter's efforts are listed below. Additionally, we were glad to have the ship's fifth engine back in operation.

- Fume hood and vent installation in the main lab with chemical locker below. This system allows for the safe use of chemicals in the lab. The fume hood worked well. Understanding how to set and operate the alarm system was not intuitive although this could be fixed with posting of the instruction manual.
- New temperature controlled container lab (within 2 deg), suited for salinity and oxygen analysis.

- New container lab divided into CTD operation section and a section with a fumehood (suitable for solvents) and explosion proof refrigerator.
- An uncontaminated seawater supply, delivered to the main lab, in which sensors (i.e. Seabird SBE 21 thermosalinograph) were installed and water samples drawn.
- Repair to the rosette container lab door.
- Removing and rewinding the CTD conducting wire on to the drum to solve the bad-wrap problem.
- Forward container lab was removed and replaced with repaired container lab from boatdeck previously used for CTD operation.
- Sink, counter and floor on outboard side of main lab replaced and/or repaired.
- Anti-fatigue mats, chairs and stools added to labs
- Foredeck container to be completed in time for the 2008 field program.

# 6. ACKNOWLEDGMENTS

The science team would like to thank the Coast Guard for their support and particularly Captains McNeill, Klebert and Potts, and the Crew of the *CCGS Louis S. St-Laurent*. In addition to everyone's assistance at sea, a substantial number of projects were completed by the ship in preparation for the summer science season resulting in very successful International Polar Year programs. We'd also like to thank the Canadian Ice Service for their assistance with ice images and weather information as well as the helicopter pilots and mechanics for their valuable help with ice observations and transport. Thanks to the *CCGS Sir Wilfrid Laurier* for transferring and transporting equipment and samples back to Victoria. Importantly, we'd like to acknowledge DFO, NSF and JAMSTEC for their continued support of this program.

# **APPENDIX A: Participants**

**Table 3. Cruise Participants** 

Person	Affiliation	Role
Sarah Zimmermann	DFO	Chief Scientist
Jane Eert	DFO	Co-Chief Scientist / CTD
Linda White	DFO	Nurtrient Analysis
Kristina Brown	DFO	Ammonium Analysis
Michael Dempsey	DFO	Chief Technician /CTD
Mary Steel	DFO	Oxygen Analysis
Hugh Maclean	DFO	CTD
Helen Drost	DFO	Zooplanktion/ CTD
Jennifer Jackson	UBC	POC Analysis
Celine Gueguin	Trent University	CDOM Analysis
Timothy Kane	DFO	CTD
Emile Didierjean	ULaval	Microbial DNA+RNA
Karen Scarcella	ULaval	Microbial DNA+RNA
Jan Mashan	111/110	Phytoplankton Filteration +
lan Wrohan	UVIC	Productivity Studies
Rick Nelson	DFO	Isotope Analysis
Motoyo Itoh	JAMSTEC	CTD/ XCTD
Richard Krishfield	WHOI	Moorings and Buoys
Kris Newhall	WHOI	Moorings and Buoys
Luc Rainville	WHOI	Moorings and Buoys
Steven Manganini	WHOI	Moorings and Buoys
Jim Dunne	WHOI	Moorings and Buoys
Jennifer Hutchings	IARC	Ice Observation
Alice Orlich	IARC	Ice Observation
Toshio Nagashima	ABC, Japan TV	Media
Yuko Mukahira	ABC, Japan TV	Media
Masakazu Nagata	ABC, Japan TV	Media

**Table 4. Principal Investigators on Shore** 

Name	Affiliation	Program
Fiona McLaughlin	DFO	CTD and chemistry
Eddy Carmack	DFO	CTD and chemistry
Andrey Proshutinsky	WHOI	WHOI moorings
Koji Shimada	JAMSTEC	XCTD
Chris Guay	OSU	Barium samples
Bill Li	DFO	Bacteria samples
John Smith	DFO	Cs-137, I-129, Pu/Am samples
Russ Hopcroft	UAF	Zooplankton net tows
John Nelson	UVic/DFO	Zooplankton net tows
Igor Polyakov	IARC	CABOS mooring

Connie Lovejoy	ULaval	Micorbial RNA/DNA samples
Diana Varela	UVic	Productivity samples

# Affiliation Abbreviation

7 Milliamon 7 No	of eviation	
DFO	Department of Fisheries and Oceans, Canada	
IARC	International Arctic Research Center, Alaska	
	Japan Agency for Marine-Earth Science	
JAMSTEC	Technology, Japan	
OSU	Oregon State University, OR	
UAF	University of Alaska Fairbanks, Alaska	
UBC	Univerisity of British Columbia, BC	
UVic	University of Victoria, BC	
	Woods Hole Oceanographic Institution,	
WHOI	Massachusetts	
ABC	Asahi Broadcasting Company	

# **APPENDIX B: Science Station Locations**

**Table 5. Rosette/CTD Casts** 

Cast #	Station	Cast Start Time (UTC)	Latitude (N)	Longitude (W)	Water Depth (m)	Cast Depth (m)	Sample #'s
1	AG5	2007/07/28 14:16	70.547	122.903	634+9	150	1-20
2	AG5	2007/07/28 15:47	70.546	122.888	614+9	618	21-43
3	BI-1	2007/07/29 10:56	73.858	127.345	188+9	189+5	44-53
4	BI-3	2007/07/29 16:49	73.812	129.591	1007+9	1011+15	54-70
5	BI-4	2007/07/29 19:51	73.777	129.973	1537+9	1487+10 m	71-91
6	BI-5	2007/07/29 23:00	73.797	130.434	2000+9	2008+9 m	92-104
7	BI-2	2007/07/30 02:50	73.851	129.174	490+9m	491 dbar	105-126
8	BI-2	2007/07/30 05:19	73.834	129.171	485+9m	232	
9	BI-2	2007/07/30 07:13	73.824	129.197	511+9	232	127-149
10	BI-6	2007/07/30 12:02	73.757	130.938	2499+9	2496+7	150-173
11	BI-7	2007/07/31 00:31	73.681	134.813	3036+9	2995+10 m	174-197
12	CB23a	2007/07/31 08:38	72.897	136.009	2729+9	2742+7 m	198-221
13	CB29	2007/07/31 21:09	71.992	140.039	2675+9m		222-233
14	CB29	2007/07/31 22:13	71.990	140.048	2675+9m		234-257
15	CB28b	2007/08/01 08:51	70.965	140.032	2033+9m	653	258-280
16	CB28b	2007/08/01 11:06	70.965	140.089	2038+9m	2039+6	281-304
17	MK-4	2007/08/01 15:25	70.814	140.053	1527+9m	1487+7	205 229
18	MK-3	2007/08/01 13:23	70.576	140.033	753+9m	m 815+9m	305-328 329-352
19	MK-3	2007/08/01 20:16	70.577	140.033	814+9m	013+3111	323-332
20	MK-3	2007/08/01 21:10	70.582	140.048	861+9		353-376
21	MK-3	2007/08/01 23:15	70.572	140.000	780+9		377-329
22	MK-2	2007/08/02 01:25	70.401	139.973	500+9		400-423
23	MK-1	2007/08/02 05:29	70.230	140.002	242+9		424-446
24	CB28aa	2007/08/02 08:36	70.003	140.009	49+9m	53	447-451
25	BL-1	2007/08/04 03:41	71.326	152.218	unknown	51	456-461
26	BL-2	2007/08/04 04:43	71.400	152.031	144+9m	146+9m	462-473
27	BL-2	2007/08/04 05:39	71.401	152.040	153+9m	149	474-492
28	BL-3	2007/08/04 07:27	71.465	151.798	557+9	567+10	493-515
29	BL-4	2007/08/04 10:19	71.502	151.657	992+9	1000+9	516-538
30	BL-6	2007/08/04 13:11	71.657	151.232	2010+9	2000+11	539-562
31	BL-8	2007/08/04 17:37	71.965	150.230	2986+9	2992+9	563-585
32	BL-8	2007/08/04 19:50	71.984	150.307	2986+9		586-609
33	CB-2a	2007/08/05 00:55	72.499	150.044	3681+9	80	610-621
34	CB-2a	2007/08/05 02:12	72.510	150.071	3682+9		622-645
35	CB-2	2007/08/05 07:42	72.998	149.979	3736+9m	3737+10	646-669
36	CB-3	2007/08/05 16:56	73.985	149.976	3815+9m	3815+19	670-693
37	CB-4	2007/08/06 04:25	74.924	150.133	3818	70	694-717
38	CB-4	2007/08/06 09:05	74.920	150.147	3822+9m	76	718-729
39	CB-4	2007/08/06 10:09	74.918	150.158	3819+9m	800	730-750
40 41	RS-6	2007/08/07 08:16	75.513 75.615	155.268	3839+9m	3830	751-773
41	RS-4 RS-1	2007/08/07 13:32	75.615 75.747	156.057 157.097	2354+9m 979+9m	2330 304	775-79 799-821
43	RS-1	2007/08/07 17:26	75.747	157.097	983+9m	971	822-844
44	RS-1	2007/08/07 17:26	75.747	156.299	1452+9m	1000	845-856
45	RS-2	2007/08/08 01:02	75.666	156.302	1452+9m	1406	857-880
46	CB-5	2007/08/08 01:02	75.200	156.288	3838+9m	1001	881-898

l 4 <del>7</del>	l on z	2007/09/00 00:24	75.005	140.050	1 2020 - 0	3819	I 000 000 I
47	CB-7 CB-8	2007/08/09 09:31 2007/08/09 18:23	75.985 76.999	149.958 150.001	3820+9m 3819+9m	3819	899-922 923-946
49	CB-9	2007/08/10 04:00	77.933	149.832	3816+9m	5	947-950
50	CB-9	2007/08/10 04:14	77.935	149.827	3816+9m	800	951-972
51	CB-9	2007/08/10 05:53	77.940	149.807	3817+9m	1000	973-996
							997-
52	CB-9	2007/08/10 07:20	77.943	149.772	3816+9m	3813	1020
53	RN-6	2007/08/11 04:03	78.354	152.615	3513+9m	3446	1021- 1044
- 55	100	2007/00/11 04:03	70.554	102.010	331313111	3440	1045-
54	RN-4	2007/08/11 08:20	78.343	153.130	2564+9m	2614	1068
							1069-
55	CB-10a2	2007/08/11 11:58	78.341	153.490	1840+9m	1000	1092 1093-
56	CB-10a2	2007/08/11 13:47	78.351	153.469	1912+9m	1880	1116
	02 .002	2001/00/11 10111	. 0.00	1001100	101210		1117-
57	CB-10a	2007/08/11 17:09	78.322	154.044	1014+9m	1000	1139
F0	CD 100	2007/09/44 40:25	70 220	154.010	1051.00	1007	1140-
58	CB-10a	2007/08/11 19:35	78.329	154.012	1051+9m	1037	1163 1164-
59	CB10aa	2007/08/11 21:43	78.337	154.323	915+9m	917	1186
							1187-
60	CB11b	2007/08/12 14:13	79.989	150.012	3811+9m	107	1198
61	CB11b	2007/08/12 15:24	79.992	149.990	3811+9m	1001	1199- 1221
	05115	2001/00/12 10:21	10.002	110.000	001110111	1001	1222-
62	CB11b	2007/08/12 20:28	79.915	150.153	3813+9m	3801	1245
63	CB11	2007/08/13 07:04	78.999	150.031	3822+9m	1000	1246- 1264
03	CBTT	2007/00/13 07.04	70.999	130.031	3022+9111	1000	1265-
64	CB9a	2007/08/14 00:53	78.038	149.240	3817+9m	1000	1288
	05.46						1289-
65	CB-12	2007/08/14 06:44	77.705	146.806	3806+9m	3803	1312 1313-
66	CB-12	2007/08/14 08:06	77.713	146.823	3807+9m	3771	1336
							1337-
67	CB-13	2007/08/14 16:28	77.307	143.239	3779+9m	5	1341
68	CB-15	2007/08/15 01:36	76.998	140.186	3725+9m	1000	1342- 1363
					0.10.00.00		1364-
69	CB-15	2007/08/15 01:52	76.999	140.187	3725+9m	1001	1387
70	CB-15	2007/08/15 08:31	77.033	140.247	3728+9m	3722	1388- 1411
70	CB-13	2007/00/13 00.31	77.033	140.247	3720+9111	3122	1411-
71	CB-15	2007/08/15 09:55	77.041	140.254	3728+9m	3742	1435
	05.46						1412-
72	CB-16	2007/08/16 02:52	77.994	140.016	3747+9m	3742	1435 1412-
72	CB-16	2007/08/16 04:10	77.998	140.023	3747+9m	3742	1435
							1436-
73	CB-16N	2007/08/16 13:00	78.952	139.942	3763+9m	3761	1459
74	CB-16N	2007/08/16 20:29	78.938	139.950	3763+9m	1000	1460- 1483
	OB TOIL	2001/00/10 20:20	70.000	100.000	070010111	1000	1484-
75	TK-1	2007/08/17 02:35	78.734	138.904	3749+9m	3747	1507
76	CD 15	2007/09/49 42:42	76.000	140.074	2717:0-		1508-
76	CB-15	2007/08/18 12:49	76.968	140.074	3717+9m		1531 1532-
77	LS-28	2007/08/19 02:05	77.012	136.514	3605+9m	3630	1555
							1556-
78	PP-7	2007/08/19 10:42	76.438	135.338	3543+9	1502	1575 1576-
79	PP-6.5	2007/08/19 14:06	76.259	133.883	3333+9m	5	1576-
							1600-
80	PP-6	2007/08/19 17:16	76.123	132.482	3030+9m	3015	1623
81	PP-4	2007/08/20 00:02	75.953	130.013	1980+9m	1956	1624- 1647
82	PP-2	2007/08/20 05:22	75.845	128.642	996+9m	999	1648-
	•				-		

		l I			1 1		1670
							1671-
83	PP-2	2007/08/20 07:22	75.837	128.708	1020+9m	1025	1693
- 00	11-2	2001/00/20 01.22	10.001	120.700	102013111	1023	1694-
84	PP-1	2007/08/20 10:39	75.846	127.793	420+9m	436	1710
04	11-1	2007/00/20 10.39	73.040	127.795	420+3111	430	1711-
85	CB-17	2007/08/21 09:17	75.992	139.980	3704	301	1711-
- 00	CD-17	2007/00/21 09.17	13.332	139.900	3704	301	1723-
86	CB-17	2007/08/21 10:58	75.984	139.986	3688	3686	1746
- 00	CB-17	2007/06/21 10.36	15.564	139.900	3000	3000	1747-
87	CB-17.5	2007/08/21 15:34	75.650	139.717	3693+9m	5	1777
- 67	CB-17.3	2007/00/21 15.54	75.050	139.717	309379111		1771-
88	CB-18	2007/08/21 19:58	75.001	140.004	3621+9m	3616	1771-
- 00	CB-10	2007/06/21 19.36	75.001	140.004	3021+9111	3010	1794
89	CB-19W	2007/00/22 06:57	74 504	111077	2724 . 0	2720	1818
- 69	CB-19W	2007/08/22 06:57	74.504	144.977	3731+9m	3729	
90	CB-21	2007/00/22 22:22	72.074	140.000	about	2404	1819-
90	CB-21	2007/08/22 22:32	73.974	140.062	about	3494	1842
04	CD 04	0007/00/00 00:40	70.050	440 404	2400.0	0.400	1843-
91	CB-21	2007/08/23 06:12	73.956	140.101	3490+9m	3483	1866
00	CD 04	0007/00/00 44-04	70.004	440.000	2500.0	4000	1867-
92	CB-21	2007/08/23 11:24	73.981	140.036	3506+9m	1000	1886
00	OD 04	0007/00/00 40 00	70.000	440.000	0.400 - 0	_	1887-
93	CB-21	2007/08/23 13:02	73.966	140.093	3492+9m	5	1890
0.4	00.04	0007/00/00 40 04	70.007	440.000	0.400.0	4000	1891-
94	CB-21	2007/08/23 13:21	73.967	140.088	3493+9m	1000	1912
							1913-
95	STA-A	2007/08/24 05:35	72.687	144.706	3498+9m	3000	1936
							1937-
96	STA-A	2007/08/24 08:00	72.674	144.747	3498+9m	1000	1960
							1961-
97	STA-A	2007/08/24 09:08	72.670	144.783	3456+9m	401	1984
							1985-
98	STA-A	2007/08/24 10:46	72.687	144.701	3463+9m	1000	2008
							2009-
99	STA-A	2007/08/24 12:05	72.688	144.697	3463+9m	3458	2032
							2033-
100	STA-A-E	2007/08/24 16:26	72.646	143.828	3426+9m	3408	2056
	STN-A95-						2057-
101	CH	2007/08/26 15:43	73.000	145.351	3561+9	1000	2080
	STN-A95-						2081-
102	CH	2007/08/26 17:13	73.011	145.368	3567+9	3562	2104
							2105-
103	CB-27	2007/08/27 03:42	73.000	139.993	3211+9	3203	2128
	1						2129-
104	CB-23a	2007/08/27 11:38	72.905	136.001	2757+9	1200	2150
	1						2151-
105	CB-31b	2007/08/27 18:08	72.271	134.297		1201	2171
106	CABOS	2007/08/28 02:41	71.831	131.798	1111	1000	
	1				1		2172-
107	CABOS	2007/08/28 03:46	71.834	131.836	1152+9m	1141	2195

**Table 6. XCTD Casts** 

Туре	Cast	Time (UT	C)			Latitude	(N)	Longitud	le (W)	Water Depth (m)	Comment
XCTD	23	2007	7	29	05:35	73	01.13	129	08.55	645	
XCTD	24	2007	7	29	06:34	73	11.61	128	44.74	480	
XCTD	25	2007	7	29	08:36	73	32.37	127	53.68	197	
XCTD	26	2007	7	29	13:01	73	50.56	128	13.15	331	
XCTD	27	2007	7	30	16:01	73	45.35	132	27.11	2809	data error below

Arctic 2007: Science Report 31 of 39

XCTD 28 2007 7 30 19:30 73 45.25 133 29:13  XCTD 29 2007 7 31 05:37 73 20:23 135 22:17  XCTD 30 2007 7 31 16:03 72 17.82 138 33:27 2585  XCTD 31 2007 7 31 16:03 72 17.82 138 33:27 2585  XCTD 32 2007 8 01 03:29 71 36:73 140 00.82 2490  XCTD 32 2007 8 01 05:50 71 17.51 139 59:95 2294  XCTD 33 2007 8 01 14:21 70 45:29 140 00.58 1470  XCTD 34 2007 8 01 14:21 70 45:29 140 00.58 1470  XCTD 35 2007 8 02 12:19 70 34.11 141 07.03 775  XCTD 36 2007 8 02 12:19 70 34.11 141 07.03 775  XCTD 37 2007 8 02 12:19 70 34.11 141 07.03 775  XCTD 38 2007 8 02 13:43 70 50:63 141 35:97 2200  XCTD 38 2007 8 02 17:48 71 28:79 143 42:58 3037  XCTD 39 2007 8 02 19:28 71 28:79 143 42:58 3037  XCTD 40 2007 8 02 19:28 71 28:79 143 42:58 3037  XCTD 41 2007 8 02 19:28 71 28:79 143 42:58 3037  XCTD 42 2007 8 02 19:28 71 28:79 143 42:58 3037  XCTD 43 2007 8 02 19:28 71 28:79 143 42:58 3037  XCTD 44 2007 8 02 19:28 71 28:79 143 42:58 3037  XCTD 44 2007 8 02 19:28 71 28:08 144 57:12 2983  XCTD 43 2007 8 03 00:21 71 45:69 148 36:03 29:16  XCTD 43 2007 8 03 00:21 71 45:69 148 36:03 29:16  XCTD 44 2007 8 03 05:39 71 56:36 152 48:41 12:00  XCTD 45 2007 8 03 05:39 71 56:36 152 48:41 12:00  XCTD 46 2007 8 03 06:59 71 56:36 152 48:41 12:00  XCTD 47 2007 8 03 06:57 71 45:69 148 36:03 29:73  XCTD 48 2007 8 03 06:57 71 45:69 148 36:03 29:73  XCTD 48 2007 8 03 06:57 71 45:69 148 36:03 29:73  XCTD 48 2007 8 03 06:59 71 45:69 148 36:03 29:73  XCTD 50 2007 8 04:28 72 09:81 151 42:80 29:75  XCTD 50 2007 8 04:28 72 09:81 151 42:80 29:75  XCTD 50 2007 8 04 12:21 71 33:97 151 28:09 146  XCTD 50 2007 8 04 12:21 71 33:97 151 28:09 146  XCTD 50 2007 8 06 01:24 74 45:05 150 08:80  XCTD 50 2007 8 06 01:24 74 45:05 150 08:80  XCTD 51 2007 8 06 01:24 74 45:05 150 08:80  XCTD 52 2007 8 06 01:24 74 45:05 150 08:80  XCTD 51 2007 8 06 01:24 74 45:05 150 08:80  XCTD 64 2007 8 06 02:24 74 45:05 150 08:80  XCTD 64 2007 8 06 01:24 74 45:05 150 08:80  XCTD 65 2007 8 06 01:24 74 45:05 150 08:80  XCTD 64 2007 8 07:17 75 30:18 149 59:26 3331  XCTD 65 2007 8 07:17 75 30:18 149 57:39 3	I											500m
XCTD	VCTD	20	2007	7	20	10.20	70	4E 0E	422	20.42		
XCTD												
XCTD   31   2007   7   31   16:03   72   17:82   138   33.27   2585   XCTD   32   2007   8   01   03:29   71   38.73   140   00:82   2490   data error below   XCTD   33   2007   8   01   05:50   71   17:51   139   59.95   2294   500m   XCTD   34   2007   8   02   11:25   70   25:99   140   00:58   1470   XCTD   36   2007   8   02   11:25   70   25:99   140   00:58   1470   XCTD   36   2007   8   02   12:19   70   34.11   141   07:03   775   XCTD   37   2007   8   02   13:43   70   50:63   1411   35:97   2200   XCTD   38   2007   8   02   15:24   71   01:49   142   37:63   2105   XCTD   39   2007   8   02   15:24   71   01:49   142   37:63   2105   XCTD   39   2007   8   02   19:28   71   28:08   144   57:12   2983   XCTD   40   2007   8   02   20:59   71   31:25   146   68:72   23004   XCTD   41   2007   8   02   22:31   71   37:34   147   19:74   2942   XCTD   42   2007   8   03   00:21   71   45:69   148   36:03   2916   XCTD   45   2007   8   03   01:57   71   54:52   149   50:30   2973   XCTD   45   2007   8   03   06:57   71   56:36   152   18:51   2050   XCTD   45   2007   8   03   06:57   71   56:36   152   18:51   2050   XCTD   47   2007   8   03   06:57   71   56:36   152   51:36   800   XCTD   49   2007   8   03   06:57   71   45:05   152   51:36   800   XCTD   49   2007   8   03   07:49   71   33:29   153   30:33   250   XCTD   50   2007   8   03   07:49   71   33:29   153   30:31   57   XCTD   50   2007   8   03   07:49   71   33:97   151   28:09   1460   XCTD   51   2007   8   04   17:26   71   26:65   151   53:23   250   XCTD   52   2007   8   04   06:55   71   26:65   151   53:23   250   XCTD   52   2007   8   05   13:29   73   29:24   150   04:63   XCTD   54   2007   8   05   13:29   73   29:24   150   04:63   XCTD   55   2007   8   05   13:29   73   29:24   150   04:63   XCTD   56   2007   8   06   07:24   74   45:05   150   08:80   XCTD   57   2007   8   06   07:24   74   45:05   150   08:80   XCTD   56   2007   8   06   07:24   74   45:05   150   08:80   XCTD   56   2007   8   06   07:24											0004	
XCTD   32   2007   8   01   03:29   71   36.73   140   00.82   2490   data error below   2294   500m   XCTD   34   2007   8   01   14:21   70   45:29   140   00.58   1470   XCTD   35   2007   8   02   11:35   70   25:99   140   52.86   443   XCTD   36   2007   8   02   12:19   70   34.11   141   07.03   775   XCTD   37   2007   8   02   12:19   70   34.11   141   07.03   775   XCTD   37   2007   8   02   15:24   71   01.49   142   37.63   2105   XCTD   39   2007   8   02   15:24   71   01.49   142   37.63   2105   XCTD   39   2007   8   02   17:48   71   28.08   144   57.12   2983   XCTD   40   2007   8   02   20:59   71   31:25   146   08.72   3004   XCTD   41   2007   8   02   22:31   71   37:34   147   19.74   2942   XCTD   43   2007   8   03   00:21   71   45.69   148   36.03   2916   XCTD   44   2007   8   03   00:21   71   45.69   148   36.03   2916   XCTD   44   2007   8   03   00:57   71   54.52   149   50.30   2973   XCTD   46   2007   8   03   00:57   71   54.52   149   50.30   2975   XCTD   46   2007   8   03   06:57   71   54.52   149   50.30   2975   XCTD   47   2007   8   03   06:57   71   54.52   149   50.30   2975   XCTD   47   2007   8   03   06:57   71   45.69   152   45.41   1200   XCTD   48   2007   8   03   06:57   71   45.65   152   45.41   1200   XCTD   48   2007   8   03   06:57   71   45.65   152   45.41   1200   XCTD   48   2007   8   03   06:57   71   45.05   152   51.36   800   XCTD   50   2007   8   03   07:49   71   33.28   153   09.13   67   XCTD   51   2007   8   04   06:55   71   46.66   150   48.15   2543   XCTD   52   2007   8   04   16:55   71   48.66   150   48.15   2543   XCTD   52   2007   8   04   16:55   71   48.66   150   48.15   2543   XCTD   52   2007   8   04   17:36   71   48.66   150   48.15   2543   XCTD   52   2007   8   06   01:24   74   45.05   150   08.80   XCTD   57   2007   8   06   01:24   74   45.05   150   04.63   XCTD   57   2007   8   06   01:24   74   45.05   150   08.80   XCTD   57   2007   8   06   01:24   74   45.05   150   08.80   XCTD   57   200												
XCTD   33   2007   8   01   05:50   71   17:51   139   59.95   2294   500m     XCTD   34   2007   8   02   11:35   70   25:99   140   00.58   1470     XCTD   35   2007   8   02   11:35   70   25:99   140   52.86   443     XCTD   36   2007   8   02   12:19   70   34:11   141   07:03   775     XCTD   36   2007   8   02   12:19   70   34:11   141   07:03   775     XCTD   37   2007   8   02   13:43   70   50:63   141   35:97   2200     XCTD   38   2007   8   02   15:24   71   01:49   142   37:63   2105     XCTD   39   2007   8   02   19:28   71   28:08   144   57:12   2983     XCTD   40   2007   8   02   20:59   71   31:25   146   08:72   3004     XCTD   41   2007   8   02   22:31   71   37:34   147   19:74   2942     XCTD   42   2007   8   03   00:21   71   45:69   148   36:03   2916     XCTD   44   2007   8   03   01:57   71   54:52   149   50:30   2973     XCTD   44   2007   8   03   06:39   71   56:36   152   18:51   2050     XCTD   46   2007   8   03   06:39   71   56:36   152   18:51   2050     XCTD   47   2007   8   03   06:37   71   45:05   152   45:41   1200     XCTD   48   2007   8   03   06:37   71   45:05   152   51:36   800     XCTD   49   2007   8   03   06:57   71   45:05   152   51:36   800     XCTD   49   2007   8   03   07:21   71   41:00   152   58:38   171     XCTD   50   2007   8   04   06:55   71   26:65   151   52:33   250     XCTD   51   2007   8   04   06:55   71   26:65   151   52:33   250     XCTD   51   2007   8   04   06:55   71   26:65   151   53:23   250     XCTD   52   2007   8   04   06:55   71   26:65   151   53:23   250     XCTD   52   2007   8   04   06:55   71   26:65   151   53:23   250     XCTD   52   2007   8   04   06:55   71   26:65   151   53:23   250     XCTD   52   2007   8   04   06:55   71   26:65   151   53:23   250     XCTD   54   2007   8   06   07:49   71   33:97   151   28:09   1460     XCTD   55   2007   8   06   07:49   71   33:97   151   28:09   1460     XCTD   56   2007   8   06   07:49   71   33:97   151   28:09   1460     XCTD   56   2007   8   06   07:45												
XCTD   33   2007   8   01   05:50   71   17:51   139   59.95   2294   500m   XCTD   34   2007   8   01   14:21   70   45:29   140   05:86   1470   XCTD   36   2007   8   02   11:35   70   25:99   140   52:86   443   XCTD   36   2007   8   02   12:19   70   34:11   141   07:03   775   XCTD   37   2007   8   02   13:43   70   50:63   141   35:97   2200   XCTD   38   2007   8   02   15:24   71   01:49   142   37:63   2105   XCTD   39   2007   8   02   17:48   71   28:79   143   42:58   3037   XCTD   40   2007   8   02   20:59   71   31:25   146   08:72   3004   XCTD   41   2007   8   02   22:31   71   37:34   147   19:74   2942   XCTD   42   2007   8   03   20:21   71   45:69   148   36:03   29:16   XCTD   44   2007   8   03   00:21   71   54:52   149   50:30   2973   XCTD   44   2007   8   03   04:26   72   09:81   151   42:80   2975   XCTD   46   2007   8   03   06:40   71   47:22   152   45:41   1200   XCTD   48   2007   8   03   06:40   71   47:22   152   45:41   1200   XCTD   48   2007   8   03   06:40   71   47:22   152   45:41   1200   XCTD   48   2007   8   03   06:57   71   45:05   152   51:36   800   XCTD   49   2007   8   03   06:57   71   45:05   152   51:36   800   XCTD   49   2007   8   03   06:57   71   45:05   152   51:36   800   XCTD   49   2007   8   04   06:55   71   26:65   151   53:23   250   XCTD   50   2007   8   04   06:55   71   26:65   151   53:23   250   XCTD   54   2007   8   04   12:21   71   33:97   151   28:09   1460   XCTD   55   2007   8   04   06:55   71   26:65   151   53:23   250   XCTD   57   2007   8   06   01:24   74   59:72   151   23:51   XCTD   56   2007   8   06   01:24   74   59:72   151   23:51   XCTD   56   2007   8   06   01:24   74   59:72   151   23:51   XCTD   56   2007   8   06   01:24   74   59:72   151   23:51   XCTD   56   2007   8   06   01:24   74   59:72   151   23:51   XCTD   57   2007   8   06   01:24   74   59:72   151   23:51   XCTD   56   2007   8   06   01:24   74   59:72   151   23:51   XCTD   56   2007   8   06   01:24   74   59:72   151   23:51	XCTD	32	2007	8	01	03:29	71	36.73	140	00.82	2490	
XCTD 35 2007 8 02 11:35 70 25:99 140 52:86 443  XCTD 36 2007 8 02 12:19 70 34.11 141 07.03 775  XCTD 37 2007 8 02 13:43 70 50:63 141 35:97 2200  XCTD 38 2007 8 02 15:24 71 01.49 142 37:63 2105  XCTD 39 2007 8 02 17:48 71 28:08 144 57:12 2983  XCTD 40 2007 8 02 20:59 71 31:25 146 08:72 3004  XCTD 41 2007 8 02 20:59 71 31:25 146 08:72 3004  XCTD 42 2007 8 02 22:31 71 37:34 147 19:74 2942  XCTD 43 2007 8 03 00:21 71 45:69 148 36:03 2916  XCTD 44 2007 8 03 01:57 71 54:52 149 50:30 2973  XCTD 44 2007 8 03 06:40 71 54:52 149 50:30 2975  XCTD 45 2007 8 03 06:40 71 47:22 152 45:41 1200  XCTD 47 2007 8 03 06:57 71 45:05 152 51:36 800  XCTD 48 2007 8 03 07:21 71 41:00 152 58:38 171  XCTD 49 2007 8 03 07:21 71 41:00 152 58:38 171  XCTD 49 2007 8 03 07:21 71 39:28 153 09:13 67  XCTD 49 2007 8 03 07:49 71 38:28 153 09:13 67  XCTD 50 2007 8 04 17:36 71 26:65 151 53:23 250  XCTD 51 2007 8 04 17:36 71 26:65 151 23:51  XCTD 55 2007 8 06 01:24 74 59:72 151 23:51  XCTD 56 2007 8 06 01:24 74 59:72 151 23:51  XCTD 57 2007 8 06 01:24 74 59:72 151 23:51  XCTD 58 NA  XCTD 59 2007 8 08 07 04:53 75 20:14 154 22:40  XCTD 59 2007 8 08 07 04:53 75 20:14 156 07:82 2076  XCTD 50 2007 8 08 07 04:53 75 20:14 154 22:40  XCTD 56 2007 8 08 07 04:53 75 20:14 156 07:82 2076  XCTD 57 2007 8 08 04 07:04 75 30:18 149 59:26 3831  XCTD 62 2007 8 08 04 07:04 75 30:18 149 59:26 3831  XCTD 62 2007 8 08 07 04:53 75 20:14 154 22:40  XCTD 57 2007 8 08 07 04:53 75 20:14 154 22:40  XCTD 58 NA  XCTD 60 2007 8 08 07 04:53 75 20:14 154 22:40  XCTD 61 2007 8 08 04:06:57 77 29:21 159 57:39 3832  XCTD 62 2007 8 08 04:07:07 75 30:18 149 57:39 3832  XCTD 62 2007 8 08 04:07:07 75 30:18 149 57:39 3832  XCTD 66 2007 8 08 07:01 75 30:18 149 57:39 3832  XCTD 66 2007 8 08 04:07:07 77 29:21 149 57:39 3832  XCTD 66 2007 8 10 01:05 77 29:21 149 57:39 3832	XCTD	33	2007	8	01	05:50	71	17.51	139	59.95	2294	
XCTD         36         2007         8         02         12:19         70         34:11         141         07.03         775           XCTD         37         2007         8         02         13:43         70         50:63         141         35.97         2200           XCTD         38         2007         8         02         15:24         71         01:49         142         37:63         2105           XCTD         39         2007         8         02         17:48         71         28:79         143         42:58         3037           XCTD         40         2007         8         02         19:28         71         28:08         144         57:12         2983           XCTD         41         2007         8         02         29:31         71         37:34         147         19:74         2942           XCTD         42         2007         8         03         00:21         71         45:69         148         36:03         29:73           XCTD         43         2007         8         03         06:26         72         09:81         151         42:80         29:75	XCTD	34	2007	8	01	14:21	70	45.29	140	00.58	1470	
XCTD         37         2007         8         02         13:43         70         50:63         141         35:97         2200           XCTD         38         2007         8         02         15:24         71         01:49         142         37:63         2105           XCTD         39         2007         8         02         17:48         71         28:79         143         42:58         3037           XCTD         40         2007         8         02         20:59         71         28:08         144         57.12         2983           XCTD         41         2007         8         02         20:31         71         31:25         146         08:72         3004           XCTD         43         2007         8         03         00:21         71         45:69         148         36:03         2916           XCTD         43         2007         8         03         00:57         71         54:59         149         50:30         2973           XCTD         45         2007         8         03         06:40         71         47:22         152         45:41         1200	XCTD	35	2007	8	02	11:35	70	25.99	140	52.86	443	
XCTD         38         2007         8         02         15:24         71         01:49         142         37:63         2105           XCTD         39         2007         8         02         17:48         71         28:79         143         42:58         3037           XCTD         40         2007         8         02         19:28         71         28:08         144         57:12         2983           XCTD         41         2007         8         02         20:59         71         31:25         146         08:72         3004           XCTD         42         2007         8         03         00:21         71         37:34         147         19:74         2942           XCTD         43         2007         8         03         01:57         71         54:52         149         50:30         2973           XCTD         45         2007         8         03         01:37         71         54:52         149         50:30         2975           XCTD         46         2007         8         03         06:40         71         47:22         15:2         45:41         1200	XCTD	36	2007	8	02	12:19	70	34.11	141	07.03	775	
XCTD         39         2007         8         02         17:48         71         28:79         143         42:58         3037           XCTD         40         2007         8         02         19:28         71         28:08         144         57:12         2983           XCTD         41         2007         8         02         20:59         71         31:25         146         08:72         3004           XCTD         42         2007         8         02         22:31         71         37:34         147         19:74         2942           XCTD         43         2007         8         03         00:21         71         45:69         148         36:03         2916           XCTD         44         2007         8         03         01:57         71         54:52         149         50:30         2973           XCTD         45         2007         8         03         06:40         71         47:22         152         45:41         1200           XCTD         47         2007         8         03         06:40         71         47:22         152         45:41         1200	XCTD	37	2007	8	02	13:43	70	50.63	141	35.97	2200	
XCTD         40         2007         8         02         19:28         71         28.08         144         57.12         2983           XCTD         41         2007         8         02         20:59         71         31.25         146         08.72         3004           XCTD         42         2007         8         02         22:31         71         37.34         147         19.74         2942           XCTD         43         2007         8         03         00:21         71         45.69         148         36.03         2916           XCTD         44         2007         8         03         01:57         71         54.52         149         50.30         2973           XCTD         45         2007         8         03         04:26         72         09.81         151         15         2050           XCTD         45         2007         8         03         06:57         71         45.05         152         18.51         2050           XCTD         48         2007         8         03         06:57         71         45.05         152         51.36         800	XCTD	38	2007	8	02	15:24	71	01.49	142	37.63	2105	
XCTD         41         2007         8         02         20:59         71         31.25         146         08.72         3004           XCTD         42         2007         8         02         22:31         71         37.34         147         19.74         2942           XCTD         43         2007         8         03         00:21         71         45.69         148         36.03         2916           XCTD         44         2007         8         03         01:57         71         54.52         149         50.30         2973           XCTD         45         2007         8         03         04:26         72         09.81         151         42.80         2975           XCTD         46         2007         8         03         06:39         71         56.36         152         18.51         2050           XCTD         47         2007         8         03         06:40         71         47.22         152         45.41         1200           XCTD         48         2007         8         03         07:21         71         41.00         152         58.38         171	XCTD	39	2007	8	02	17:48	71	28.79	143	42.58	3037	
XCTD         42         2007         8         02         22:31         71         37.34         147         19.74         2942           XCTD         43         2007         8         03         00:21         71         45.69         148         36.03         2916           XCTD         44         2007         8         03         01:57         71         54.52         149         50.30         2973           XCTD         45         2007         8         03         04:26         72         09.81         151         42.80         2975           XCTD         46         2007         8         03         05:39         71         56.36         152         18.51         2050           XCTD         47         2007         8         03         06:40         71         47.22         152         45.41         1200           XCTD         48         2007         8         03         06:57         71         45.05         152         51.36         800           XCTD         49         2007         8         03         07:24         71         38.28         153         09.13         171	XCTD	40	2007	8	02	19:28	71	28.08	144	57.12	2983	
XCTD         43         2007         8         03         00:21         71         45.69         148         36.03         2916           XCTD         44         2007         8         03         01:57         71         54.52         149         50.30         2973           XCTD         45         2007         8         03         04:26         72         09.81         151         42.80         2975           XCTD         46         2007         8         03         05:39         71         56.36         152         18.51         2050           XCTD         47         2007         8         03         06:40         71         47.22         152         45.41         1200           XCTD         48         2007         8         03         06:57         71         45.05         152         51.36         800           XCTD         49         2007         8         03         07:49         71         38.28         153         09.13         67           XCTD         50         2007         8         04         06:55         71         26.65         151         53.23         250	XCTD	41	2007	8	02	20:59	71	31.25	146	08.72	3004	
XCTD         44         2007         8         03         01:57         71         54:52         149         50:30         2973           XCTD         45         2007         8         03         04:26         72         09:81         151         42:80         2975           XCTD         46         2007         8         03         05:39         71         56:36         152         18:51         2050           XCTD         47         2007         8         03         06:40         71         47:22         152         45:41         1200           XCTD         48         2007         8         03         06:57         71         45:05         152         51:36         800           XCTD         49         2007         8         03         07:49         71         38:28         153         09:13         67           XCTD         50         2007         8         04         06:55         71         26:65         151         53:23         250           XCTD         51         2007         8         04         17:36         71         48:66         150         48:15         2543	XCTD	42	2007	8	02	22:31	71	37.34	147	19.74	2942	
XCTD         44         2007         8         03         01:57         71         54:52         149         50:30         2973           XCTD         45         2007         8         03         04:26         72         09:81         151         42:80         2975           XCTD         46         2007         8         03         06:40         71         47:22         152         18:51         2050           XCTD         48         2007         8         03         06:40         71         47:22         152         45:41         1200           XCTD         48         2007         8         03         06:57         71         45:05         152         51:36         800           XCTD         49         2007         8         03         07:21         71         41:00         152         58:38         171           XCTD         50         2007         8         03         07:49         71         38:28         153         09:13         67           XCTD         51         2007         8         04         12:21         71         33:97         151         28:09         1460	XCTD	43	2007	8	03	00:21	71	45.69	148	36.03	2916	
XCTD         45         2007         8         03         04:26         72         09.81         151         42.80         2975           XCTD         46         2007         8         03         05:39         71         56.36         152         18.51         2050           XCTD         47         2007         8         03         06:40         71         47.22         152         45.41         1200           XCTD         48         2007         8         03         06:57         71         45.05         152         51.36         800           XCTD         49         2007         8         03         07:21         71         41.00         152         58.38         171           XCTD         50         2007         8         04         06:55         71         26.65         151         53.23         250           XCTD         51         2007         8         04         17:36         71         48.66         150         48.15         2543           XCTD         53         2007         8         05         13:29         73         29:24         150         04.63           XCTD	XCTD	44	2007	8	03	01:57	71	54.52	149	50.30		
XCTD         46         2007         8         03         05:39         71         56:36         152         18:51         2050           XCTD         47         2007         8         03         06:40         71         47:22         152         45:41         1200           XCTD         48         2007         8         03         06:57         71         45:05         152         51:36         800           XCTD         49         2007         8         03         07:21         71         41:00         152         58:38         171           XCTD         50         2007         8         03         07:49         71         38.28         153         09:13         67           XCTD         51         2007         8         04         06:55         71         26:65         151         53:23         250           XCTD         52         2007         8         04         17:36         71         48:66         150         48:15         2543           XCTD         53         2007         8         05         00:00         74         29:13         151         23:51           XCTD	XCTD	45	2007	8	03	04:26	72	09.81	151	42.80	2975	
XCTD         47         2007         8         03         06:40         71         47.22         152         45.41         1200           XCTD         48         2007         8         03         06:57         71         45.05         152         51.36         800           XCTD         49         2007         8         03         07:21         71         41.00         152         58.38         171           XCTD         50         2007         8         04         06:55         71         26.65         151         53.23         250           XCTD         51         2007         8         04         06:55         71         26.65         151         53.23         250           XCTD         52         2007         8         04         12:21         71         33.97         151         28.09         1460           XCTD         53         2007         8         04         17:36         71         48.66         150         48.15         2543           XCTD         53         2007         8         05         00:00         74         29.13         151         23.51           XCTD							71					
XCTD         48         2007         8         03         06:57         71         45.05         152         51.36         800           XCTD         49         2007         8         03         07:21         71         41.00         152         58.38         171           XCTD         50         2007         8         04         06:55         71         26.65         151         53.23         250           XCTD         51         2007         8         04         12:21         71         33.97         151         28.09         1460           XCTD         52         2007         8         04         17:36         71         48.66         150         48.15         2543           XCTD         53         2007         8         05         13:29         73         29.24         150         04.63           XCTD         54         2007         8         05         00:00         74         29.13         151         23.51           XCTD         56         2007         8         06         01:24         74         45.05         150         08.80           XCTD         57         2007		47			03		71					
XCTD       49       2007       8       03       07:21       71       41.00       152       58.38       171         XCTD       50       2007       8       03       07:49       71       38.28       153       09.13       67         XCTD       51       2007       8       04       06:55       71       26.65       151       53.23       250         XCTD       52       2007       8       04       12:21       71       33.97       151       28.09       1460         XCTD       53       2007       8       04       17:36       71       48.66       150       48.15       2543         XCTD       54       2007       8       05       13:29       73       29.24       150       04.63         XCTD       55       2007       8       05       00:00       74       29.13       151       23.51         XCTD       56       2007       8       06       22:42       74       45.05       150       08.80         XCTD       57       2007       8       06       01:24       74       59.72       151       23.51         XCTD		48			03		71					
XCTD       51       2007       8       04       06:55       71       26.65       151       53.23       250         XCTD       52       2007       8       04       12:21       71       33.97       151       28.09       1460         XCTD       53       2007       8       04       17:36       71       48.66       150       48.15       2543         XCTD       54       2007       8       05       13:29       73       29.24       150       04.63         XCTD       55       2007       8       05       00:00       74       29.13       151       23.51         XCTD       56       2007       8       06       22:42       74       45.05       150       08.80         XCTD       57       2007       8       06       01:24       74       59.72       151       23.51         XCTD       58       NA       XCTD       59       2007       8       07       04:53       75       20.14       154       22.40         XCTD       59       2007       8       07       19:19       75       47.00       157       30.31							71					
XCTD       51       2007       8       04       06:55       71       26.65       151       53.23       250         XCTD       52       2007       8       04       12:21       71       33.97       151       28.09       1460         XCTD       53       2007       8       04       17:36       71       48.66       150       48.15       2543         XCTD       54       2007       8       05       13:29       73       29.24       150       04.63         XCTD       55       2007       8       05       00:00       74       29.13       151       23.51         XCTD       56       2007       8       06       22:42       74       45.05       150       08.80         XCTD       57       2007       8       06       01:24       74       59.72       151       23.51         XCTD       58       NA       XCTD       59       2007       8       07       04:53       75       20.14       154       22.40         XCTD       59       2007       8       07       19:19       75       47.00       157       30.31	XCTD	50	2007	8	03	07:49	71	38.28	153	09.13	67	
XCTD       52       2007       8       04       12:21       71       33.97       151       28.09       1460         XCTD       53       2007       8       04       17:36       71       48.66       150       48.15       2543         XCTD       54       2007       8       05       13:29       73       29.24       150       04.63         XCTD       55       2007       8       05       00:00       74       29.13       151       23.51         XCTD       56       2007       8       06       22:42       74       45.05       150       08.80         XCTD       57       2007       8       06       01:24       74       59.72       151       23.51         XCTD       58       NA       XCTD       59       2007       8       06       01:24       74       59.72       151       23.51         XCTD       59       2007       8       07       04:53       75       20.14       154       22.40         XCTD       60       2007       8       07       19:19       75       47.00       157       30.31         XCTD	XCTD	51	2007	8	04	06:55	71	26.65	151	53.23	250	
XCTD       54       2007       8       05       13:29       73       29.24       150       04.63         XCTD       55       2007       8       05       00:00       74       29.13       151       23.51         XCTD       56       2007       8       06       22:42       74       45.05       150       08.80         XCTD       57       2007       8       06       01:24       74       59.72       151       23.51         XCTD       58       NA         XCTD       59       2007       8       07       04:53       75       20.14       154       22.40         XCTD       60       2007       8       07       19:19       75       47.00       157       30.31         XCTD       61       2007       8       08       02:51       75       38.01       156       07.82       2076         XCTD       62       2007       8       08       04:04       75       34.76       155       56.06       3000         XCTD       63       2007       8       09       07:01       75       30.18       149       57.39       3831	XCTD	52	2007	8	04		71		151		1460	
XCTD       54       2007       8       05       13:29       73       29.24       150       04.63         XCTD       55       2007       8       05       00:00       74       29.13       151       23.51         XCTD       56       2007       8       06       22:42       74       45.05       150       08.80         XCTD       57       2007       8       06       01:24       74       59.72       151       23.51         XCTD       58       NA         XCTD       59       2007       8       07       04:53       75       20.14       154       22.40         XCTD       60       2007       8       07       19:19       75       47.00       157       30.31         XCTD       61       2007       8       08       02:51       75       38.01       156       07.82       2076         XCTD       62       2007       8       08       04:04       75       34.76       155       56.06       3000         XCTD       63       2007       8       09       07:01       75       30.18       149       57.39       3832	XCTD	53	2007	8	04	17:36	71	48.66	150	48.15	2543	
XCTD       56       2007       8       06       22:42       74       45.05       150       08.80         XCTD       57       2007       8       06       01:24       74       59.72       151       23.51         XCTD       58       NA         XCTD       59       2007       8       07       04:53       75       20.14       154       22.40         XCTD       60       2007       8       07       19:19       75       47.00       157       30.31         XCTD       61       2007       8       08       02:51       75       38.01       156       07.82       2076         XCTD       62       2007       8       08       04:04       75       34.76       155       56.06       3000         XCTD       63       2007       8       09       07:01       75       30.18       149       59.26       3831         XCTD       64       2007       8       09       15:12       76       29.87       149       57.39       3832         XCTD       65       2007       8       11       01:08       78       9.593       151	XCTD	54	2007	8	05	13:29	73	29.24	150	04.63		
XCTD       57       2007       8       06       01:24       74       59.72       151       23.51         XCTD       58       NA         XCTD       59       2007       8       07       04:53       75       20.14       154       22.40         XCTD       60       2007       8       07       19:19       75       47.00       157       30.31         XCTD       61       2007       8       08       02:51       75       38.01       156       07.82       2076         XCTD       62       2007       8       08       04:04       75       34.76       155       56.06       3000         XCTD       63       2007       8       09       07:01       75       30.18       149       59.26       3831         XCTD       64       2007       8       09       15:12       76       29.87       149       57.39       3832         XCTD       65       2007       8       10       01:05       77       29.21       149       57.39         XCTD       66       2007       8       11       01:08       78       9.593       151	XCTD	55	2007	8	05	00:00	74	29.13	151	23.51		
XCTD       58       NA         XCTD       59       2007       8       07       04:53       75       20.14       154       22.40         XCTD       60       2007       8       07       19:19       75       47.00       157       30.31         XCTD       61       2007       8       08       02:51       75       38.01       156       07.82       2076         XCTD       62       2007       8       08       04:04       75       34.76       155       56.06       3000         XCTD       63       2007       8       09       07:01       75       30.18       149       59.26       3831         XCTD       64       2007       8       09       15:12       76       29.87       149       57.39       3832         XCTD       65       2007       8       10       01:05       77       29.21       149       57.39         XCTD       66       2007       8       11       01:08       78       9.593       151       04.84         XCTD       67       2007       8       11       07:48       78       20.84       153	XCTD	56	2007	8	06	22:42	74	45.05	150	08.80		
XCTD       59       2007       8       07       04:53       75       20.14       154       22.40         XCTD       60       2007       8       07       19:19       75       47.00       157       30.31         XCTD       61       2007       8       08       02:51       75       38.01       156       07.82       2076         XCTD       62       2007       8       08       04:04       75       34.76       155       56.06       3000         XCTD       63       2007       8       09       07:01       75       30.18       149       59.26       3831         XCTD       64       2007       8       09       15:12       76       29.87       149       57.39       3832         XCTD       65       2007       8       10       01:05       77       29.21       149       57.39         XCTD       66       2007       8       11       01:08       78       9.593       151       04.84         XCTD       67       2007       8       11       07:48       78       20.84       153       02.25       2900	XCTD	57	2007	8	06	01:24	74	59.72	151	23.51		
XCTD       60       2007       8       07       19:19       75       47.00       157       30.31         XCTD       61       2007       8       08       02:51       75       38.01       156       07.82       2076         XCTD       62       2007       8       08       04:04       75       34.76       155       56.06       3000         XCTD       63       2007       8       09       07:01       75       30.18       149       59.26       3831         XCTD       64       2007       8       09       15:12       76       29.87       149       57.39       3832         XCTD       65       2007       8       10       01:05       77       29.21       149       57.39         XCTD       66       2007       8       11       01:08       78       9.593       151       04.84         XCTD       67       2007       8       11       07:48       78       20.84       153       02.25       2900		58	NA									
XCTD       60       2007       8       07       19:19       75       47.00       157       30.31         XCTD       61       2007       8       08       02:51       75       38.01       156       07.82       2076         XCTD       62       2007       8       08       04:04       75       34.76       155       56.06       3000         XCTD       63       2007       8       09       07:01       75       30.18       149       59.26       3831         XCTD       64       2007       8       09       15:12       76       29.87       149       57.39       3832         XCTD       65       2007       8       10       01:05       77       29.21       149       57.39         XCTD       66       2007       8       11       01:08       78       9.593       151       04.84         XCTD       67       2007       8       11       07:48       78       20.84       153       02.25       2900	XCTD	59	2007	8	07	04:53	75	20.14	154	22.40		
XCTD       61       2007       8       08       02:51       75       38.01       156       07.82       2076         XCTD       62       2007       8       08       04:04       75       34.76       155       56.06       3000         XCTD       63       2007       8       09       07:01       75       30.18       149       59.26       3831         XCTD       64       2007       8       09       15:12       76       29.87       149       57.39       3832         XCTD       65       2007       8       10       01:05       77       29.21       149       57.39         XCTD       66       2007       8       11       01:08       78       9.593       151       04.84         XCTD       67       2007       8       11       07:48       78       20.84       153       02.25       2900		60	2007	8	07		75	47.00	157	30.31		
XCTD       62       2007       8       08       04:04       75       34.76       155       56.06       3000         XCTD       63       2007       8       09       07:01       75       30.18       149       59.26       3831         XCTD       64       2007       8       09       15:12       76       29.87       149       57.39       3832         XCTD       65       2007       8       10       01:05       77       29.21       149       57.39         XCTD       66       2007       8       11       01:08       78       9.593       151       04.84         XCTD       67       2007       8       11       07:48       78       20.84       153       02.25       2900		61	2007	8	08	02:51	75	38.01	156	07.82	2076	
XCTD       63       2007       8       09       07:01       75       30.18       149       59.26       3831         XCTD       64       2007       8       09       15:12       76       29.87       149       57.39       3832         XCTD       65       2007       8       10       01:05       77       29.21       149       57.39         XCTD       66       2007       8       11       01:08       78       9.593       151       04.84         XCTD       67       2007       8       11       07:48       78       20.84       153       02.25       2900		62		8	08		75				3000	
XCTD     64     2007     8     09     15:12     76     29.87     149     57.39     3832       XCTD     65     2007     8     10     01:05     77     29.21     149     57.39       XCTD     66     2007     8     11     01:08     78     9.593     151     04.84       XCTD     67     2007     8     11     07:48     78     20.84     153     02.25     2900		63										
XCTD     65     2007     8     10     01:05     77     29.21     149     57.39       XCTD     66     2007     8     11     01:08     78     9.593     151     04.84       XCTD     67     2007     8     11     07:48     78     20.84     153     02.25     2900												
XCTD     66     2007     8     11     01:08     78     9.593     151     04.84       XCTD     67     2007     8     11     07:48     78     20.84     153     02.25     2900												
XCTD 67 2007 8 11 07:48 78 20.84 153 02.25 2900												
											2900	
XCTD 69 2007 8 11 16:10 78 20.93 153 46.56												

VOTD	70	2007	0	40	00.00	70	00.40	450	45.05	4004	ĺ
XCTD	70 71	2007	8	12	00:22	78	28.42	153	45.25	1964	
XCTD	71	NA 2007	0	40	04.57	70	07.77	450	04.00	2004	
XCTD	72	2007	8	12	01:57	78 70	37.77	153	24.08	3294	
XCTD	73	2007	8	12	04:18	78 70	57.76	152	36.54	3632	
XCTD	74 75	2007	8	12	07:36	79 70	19.08	151	35.54	3830	
XCTD	75 76	2007	8	12	07:36	79 70	19.74	151	35.33	3830 3820	
XCTD	76	2007	8	12	10:00	79 70	39.41	150	54.59		
XCTD	77	2007	8	13	02:37	79 70	30.01	150	05.24	3826	
XCTD	78	2007	8	13	04:59	79 70	16.67	150	02.61	3828	
XCTD	79	2007	8	13	10:34	78 70	40.45	150	02.66	3832	
XCTD	80	2007	8	13 14	13:04	78 77	20.71	150 148	02.77	3827	
XCTD	81	2007	8		04:12	77 77	54.14		19.00	3826	
	82	2007	8	14	13:41	77 77	28.75	145	02.88	3802	
XCTD	83	2007 2007	8	14 15	22:50 22:53	77 77	09.13 30.24	141 140	38.58		
	84		8	15 16		77 78		140	00.68	3771	
XCTD	85 ee	2007	8		08:51	76 76	29.02	138	01.01 15.38	3111	
XCTD	86 87	2007 2007	8	17 19	21:25	76 76	49.48	135		3614	
XCTD			8		07:01		42.46		52.92		
	88 89	2007	8	19 19	14:24 22:10	76 76	31.64	136	28.64	3430 2535	
XCTD		2007 2007	8			76 75	01.00	132 129	02.00	2535 1506	
	90		8	20 20	03:30	75 75	50.48		21.10		
XCTD	91	2007	8		09:42		49.08	128	15.73	548	
XCTD	92 93	2007	8	20 20	17:42	75 75	38.26	130	16.54	1881	
XCTD		2007 2007	8		18:16	75 75	38.06	130 131	40.94	2111 2557	
	94		8	20	20:06		35.02		31.32		
XCTD	95	2007	8	20	22:44	75 75	42.15	132	38.82	3006	
XCTD	96	2007	8	21 21	00:20	75 75	42.35	133 134	18.87	3183	
XCTD	97 98	2007	8		01:06	75 75	45.52 47.91		16.82	3379	
XCTD	99	2007 2007	8	21 21	02:19 04:16	75 75	47.81 53.32	135 136	06.07 40.25	3459 3577	
XCTD		2007						138		3638	
XCTD	100 101	2007	8 8	21 21	06:25 16:42	75 75	54.91 30.74	139	12.75 49.38	3693	
XCTD	101	2007	8	22	01:22	74	52.97	141	49.30	3093	
XCTD	102	2007	8	22	04:05	74	43.38	143	23.59		
XCTD	103	2007	8	22	12:09	74 74	18.34	143	23.39	3704	
XCTD	104	2007	8	22	14:55	74 74	10.42	143	42.55	3645	
XCTD	105	2007		23		73		141	10.80	3043	
XCTD	106	2007	8 8	23 24	21:41 00:04	73 73	37.90 17.13	141	12.90	3526	
XCTD	107	2007	8	24	02:23	73 72	56.81	143	20.25	3453	
XCTD	108	2007	8	24	16:14	72 72	38.78	143	49.97	3433 3427	
XCTD	110	2007	8	24	20:39	72 72	36.76 09.47	143	49.97 21.93	3427	
XCTD	111	2007	8	24		72 71	40.81	143	13.14	JZZI	
XCTD	111			24 25	23:32 02:40	71	58.66	143		1897	
XCTD	112	2007 2007	8	25 25		70 70		142	33.60	1897	
					04:03		50.36		37.50		
XCTD	114	2007	8	25	05:05	70	37.90	141	06.22	1052	

1											1
XCTD	115	2007	8	25	23:38	70	25.67	140	00.43	550	
XCTD	116	2007	8	26	01:49	70	56.79	140	00.21	2018	
XCTD	117	2007	8	26	11:26	71	58.76	145	17.96	3340	
XCTD	118	2007	8	27	01:39	73	02.61	138	04.91	3387	
XCTD	119	2007	8	27	08:15	72	56.67	138	04.91	2878	
XCTD	120	2007	8	27	16:22	72	18.27	135	12.00		
XCTD	121	2007	8	27	21:23	72	00.74	132	48.60		
XCTD	122	2007	8	28	06:39	71	35.35	131	05.90	605	
XCTD	123	2007	8	28	07:18	71	27.90	130	44.69	267	

Table 7. XBT Casts

T	0	Time a // !!	TC)			1 -424	(AI)	Lamater	(140)	Water Depth	Comment
Туре	Cast	Time (U				Latitude		Longitude		(m)	Comment
XBT	50	2007	8	01	3:40	71	36.73	140	00.82	2480	bad data
XBT	51	2007	8	01	3:40	71	36.73	140	00.82	2480	bad data
XBT	52	2007	8	01	3:47	71	36.73	140	00.82	2480	bad data
XBT	53	2007	8	01	3:48	71	36.73	140	00.82	2480	failed
XBT	54	2007	8	01	5:50	70	55.44	140	10.36	1861	500m
XBT	55	2007	8	01	13:25	70	39.48	140	00.81	1297	bad data
XBT	56	2007	8	01	17:39	70	38.97	140	00.98	1297	
XBT	NA										
XBT	58	2007	8	02	0:39	70	28.29	139	59.94	650	
XBT	59	2007	8	02	4:40	70	18.94	139	59.98	450	bad data failed
XBT	60	2007	8	02	4:47	70	18.94	139	59.98	450	500m
XBT	NA										
XBT	62	2007	8	02	7:05	70	08.56	140	00.47	110	
XBT	NA										
XBT	64	2007	8	02	7:05	70	08.56	140	00.47	110	
XBT	NA										
XBT	66	2007	8	02	7:33	70	05.23	140	00.34	80	
XBT	67	2007	8	02	7:36	70	05.23	140	00.34	80	
XBT	NA										failed
XBT	69	2007	8	24	14:47	72	41.56	144	35.42		150m failed
XBT	70	2007	8	24	14:59	72	40.80	144	29.00		300m failed
XBT	71	2007	8	24	15:09	72	40.79	144	23.04		200m failed
XBT	72	2007	8	24	15:28	72	40.32	144	11.33		150m failed
XBT	73	2007	8	24	15:43	72	39.69	144	02.60		300m
XBT	74	2007	8	24	16:20	72	38.77	143	49.76		
XBT	75	2007	8	25	07:13	70	09.56	139	59.93		
XBT	76	2007	8	25	21:57	70	10.20	140	00.00	58	

Arctic 2007: Science Report

1											1
XBT	77	2007	8	25	22:01	70	16.80	140	00.00	58	
XBT	78	2007	8	25	22:50	70	13.80	140	00.00	270	
XBT	79	2007	8	25	23:10	70	14.92	140	00.13	300	
XBT	80	2007	8	26	00:17	70	34.36	140	00.39	771	
XBT	81	2007	8	26	01:00	70	44.88	140	80.00	1479	
XBT	82	2007	8	26	20:29	73	01.92	144	52.05		
XBT	83	2007	8	26	21:51	73	05.30	144	07.87		
XBT	84	2007	8	26	21:56	73	05.27	144	04.57	1675	
XBT	85	2007	8	26	23:00	73	00.45	143	28.64		
XBT	NA										
XBT	87	2007	8	27	07:30	71	24.87	130	39.96	377	
XBT	88	2007	8	27	07:46	71	23.71	130	32.23	84	

**Table 8. XCP Casts** 

TIME (UTC)	CAST TYPE	EVENT No.	Lat	itude (N)	Longi	itude (W)	BOTTOM DEPTH	COMMENTS
2007/07/29 21:20	XCP	CP-1	73	46.777	129	59.294	1976m	Serial #07011002; from ship; FAILED
2007/08/01 16:03	XCP	CP-2	70	48.889	140	4.46	1528m	Serial #07011008; from FRC
2007/08/04 06:32	XCP	CP-3	71	24.54	152	2.659	174m	Serial #07011005; from ship; slip-line caught
2007/08/04 11:58	XCP	CP-4	71	33.071	151	28.9	1453m	Serial #07011009; from ship
2007/08/04 22:09	XCP	CP-5	72	0.089	150	21.725	3052m	Serial #07021003; from ship
2007/08/05 19:02	XCP	CP-6	73	59.504	150	1.911	3827m	Serial #07031002; from FRC
2007/08/07 23:39	XCP	CP-7	75	39.97	156	17.859	1448m	Serial #07031004; from FRC
2007/08/13 21:13	XCP	CP-8	78	1.313	149	12.067	3825m	Serial #07031006; from ice
2007/08/16 21:05	XCP	CP-9	78	55.841	139	58.603	3772m	Serial #07031007; from ice
2007/08/20 15:15	XCP	CP-10	75	45.978	129	51.981	1680m	Serial #07031024; from FRC

# **Vertical Net Tows**

Table 9. Sampling locations. Key to net operators are HD (Helen Drost) and HM (Hugh Maclean).

	Net Casts 2007								
Net event	Station Name	CTD cast #	Date (UTC)	Time (UTC)	Approx. Max Net Depth (m)	Approx. Water Depth (m) +9	Biomass Sample	Cast done by	Notes
1	BI-2	7	7/30/07	4:30	100	491		НМ	
2	BI-2	7	7/30/07	5:00	100	491	6a	HM	Flow meter #4 (53um) broken (see log book
3	BI_6	10	7/30/07	12:50	100	2504		HD	(666.69.266.
4	BI_6	10	7/30/07	13:03	100	2504	6b	HD	no wash down and 150 codend had a crack in top (replaced it)
5	CB28b	16	1/08/07	10:20	100	2046	0.0	HD	top (ropiacou it)
6	CB28b	16	1/08/07	10:35	100	2046	6c	HD	
7	MK-2	22	2/08/07	2:35	100	524		НМ	
8	MK-2	22	2/08/07	2:50	100	524	6f	НМ	
9	MK-1	23	2/08/07	6:15	100	243		HD	
10	MK-1	23	2/08/07	6:30	100	243	3a,3b	HD	
11	BL-2	27	4/08/07	4:53	100	160		HM	
12	BL-2	27	4/08/07	5:15	100	160	3c, 3d	HM	
13	BL-4	29	4/08/07	10:43	100	1002		HD	
14	BL-4	29	4/08/07	10:57	100	1002	3e, 3f	HD	
15 16	BL-8	32	4/08/07	20:16	100	2995		HM	
17	BL-8	32	4/08/07	20:30	100	2995	4a	HM	
18	CB-2	35 35	5/08/07 5/08/07	14:30 14:38	100	3745 3745	4b	HD HD	
19	CB-2	37	6/08/07	5:00	100	3829	40	HM	
20	CB-4	37	6/08/07	5:15	100	3829	4c	HM	
21	RS-4	41	7/08/07	14:42	100	2349	10	HD	
22	RS-4	41	7/08/07	15:00	100	2349	4d	HD	
23	CB-8	48	9/08/07	21:45	100	3828		НМ	
24	CB-8	48	9/08/07	22:00	100	3828	4e	НМ	
25	CB-9	50	10/08/07	7:30	100	3829		HD	
26	CB-9	50	10/08/07	7:45	100	3829	4f	HD	
27	RN-6	53	11/08/07	4:35	100	3517		HM	
28	RN-6	53	11/08/07	4:47	100	3517	2a	HM	
29	CB-10a2	55	11/08/07	12:02	100	1832		HD	
30 31	CB-10a2	55	11/08/07	12:40	100	1832	2b	HD	
32	CB-15	71	15/08/07	11:15	100	3728	0-	HD	
33	CB-15 CB-16	71 72	15/08/07 16/08/07	11:30 3:38	100	3728 3749	2c	HD HD	
34	CB-16	72	16/08/07	3:50	100	3749	2d	HD	
35	CB-15	76	18/8/07	12:16	500	3749	<u> </u>	HD	
36	-	-	-	-	-	-	-	-	this event number was skipped
37	PP-4	81	20/8/07	103	100	1981		НМ	

38	PP-4	81	20/8/07	123	100	1981		НМ	
39	PP-4	81	20/8/07	137	100	1981	2e	НМ	
40	PP-1	84	20/8/07	1100	100	438		HD	
41	PP-1	84	20/8/07	1117	100	438	2f	HD	
42	CB-18	88	21/8/07	2037	100	3621		НМ	
43	CB-18	88	21/8/07	2049	100	3621	5a	НМ	
44	CB-21	91	23/8/07	643	100	3490		HD	15-20 knot wind and stopped at 40meters going up as net was under ship for approx. 2 mins.
45	CB-21	91	23/8/07	648	100	3490	5b	HD	no angle on 2nd cast - wind dropped.
46	Stn A.	99	24/8/07	1225	100	3498		HD	
47	Stn A.	99	24/8/07	1242	100	3498	5c	HD	
48	CABOS	107	27/8/07	412	100	1167		НМ	
49	CABOS	107	27/8/07	427	100	1167	5d	НМ	

**Table 10. Large Volume Pump Casts** 

LVP	LVP	LVP	LVP	LVP	Filter	LVP	Vol.	Note
Cast #	Location ID	date	LAT. (N)	LON. (W)	Type (142mm)	Depth	gal.	
1	BGFE-A	06/08/2007	74° 55.22	150° 08.83	GFF	2000	104.7	ok
1	BGFE-A	06/08/2007	74° 55.22	150° 08.83	Versapore (0.4u)	1980	70.8	ok
2	BGFE-B	10/08/2007	77° 56.61	149° 46.30	GFF	2000	111.3	ok
2	BGFE-B	10/08/2007	77° 56.61	149° 46.30	Versapore (0.4u)	1980	90.0	ok
3	BGFE-C	15/08/2007	77° 02.47	140° 15.26	GFF	2920	208.0	ok
3	BGFE-C	15/08/2007	77° 02.47	140° 15.26	Versapore (0.4u)	2900	165.5	ok
3	BGFE-C	15/08/2007	77° 02.47	140° 15.26	GFF	1900	211.2	ok
3	BGFE-C	15/08/2007	77° 02.47	140° 15.26	Versapore (0.4u)	1880	129.7	ok
4	BGFE-C	18/08/2007	76° 58.06	140° 04.03	GFF	1020	224.0	ok
4	BGFE-C	18/08/2007	76° 58.06	140° 04.03	Versapore (0.4u)	1000	143.5	ok
4	BGFE-C	18/08/2007	76° 58.06	140° 04.03	GFF	520	81.0	2 GFF filters
4	BGFE-C	18/08/2007	76° 58.06	140° 04.03	Versapore (0.4u)	500	103.7	ok
5	BGFE-D	22/08/2007	73° 58.523	140° 03.685	GFF	2920	212.5	ok
5	BGFE-D	22/08/2007	73° 58.523	140° 03.685	Versapore (0.4u)	2900	160.5	ok

5	BGFE-D	22/08/2007	73° 58.523	140° 03.685	GFF	1900	67.0	sudden pressure release
5	BGFE-D	22/08/2007	73° 58.523	140° 03.685	Versapore (0.4u)	1880	128.0	ok
6	BGFE-D	23/08/2007	73° 57.43	140° 05.97	GFF	1020	202.0	ok
6	BGFE-D	23/08/2007	73° 57.43	140° 05.97	Versapore (0.4u)	1000	168.0	ok
6	BGFE-D	23/08/2007	73° 57.43	140° 05.97	GFF	520	22.0	sudden pressure release
6	BGFE-D	23/08/2007	73° 57.43	140° 05.97	Versapore (0.4u)	500	121.0	ok

# **CABOS Recovered Mooring:**

# Canadian CABOS (F) As Deployed 2006

